

Duval Map

.

.

21C (72) 20 3710 -SCHOOL SHOP RIO GR LOREE ST ann ag 1:4,514 0.075 A. O. CN SEM

Exhibit 1 Page 2 of 5

August 8, 2019

0

0.05

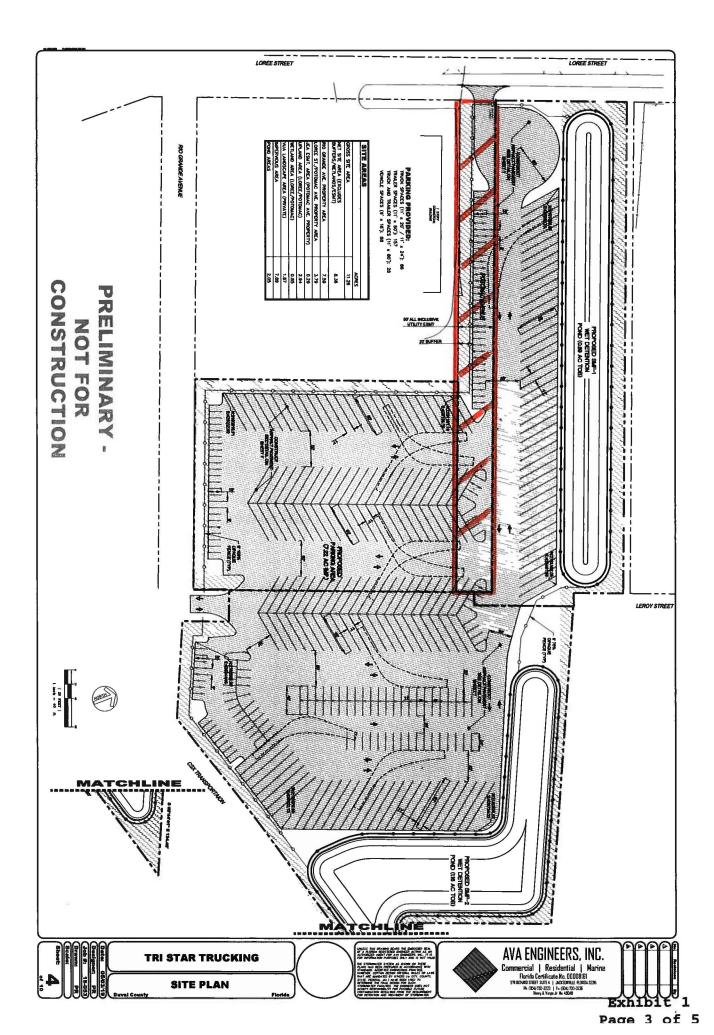
0.1

0.2 km

0.15 mi

0

0.0375



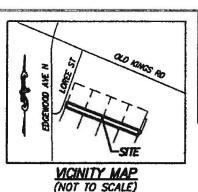


EXHIBIT "A"

LEGAL DESCRIPTION:

. .

A PORTION OF POTOMAC AVENUE, A PLATTED 50.00 FOOT RIGHT OF WAY, BILTMORE GARDENS, ACCORDING TO THE PLAT THEREOF, AS RECORDED IN PLAT BOOK 13, PAGE 74, OF THE PUBLIC RECORDS OF DUVAL COUNTY, FLORIDA IN SECTION 55, TOWNSHIP 2 SOUTH, RANGE 26 EAST AND BEING MORE PARTICULARLY DESCRIBED AS FOLLOWS:

BEGIN AT THE SOUTHWEST CORNER OF TRACT 14 OF SAID BILTMORE GARDENS; THENCE RUN SOUTH 69'24'52" EAST ALONG THE NORTH RIGHT OF WAY LINE OF SAID POTOMAC AVENUE, AS SHOWN ON SAID PLAT OF BILTMORE GARDENS, A DISTANCE OF 690.45 FEET TO THE SOUTHEAST CORNER OF TRACT 3 OF SAID BILTMORE GARDENS; THENCE RUN SOUTH 20'33'20" WEST, A DISTANCE OF 50.00 FEET TO THE NORTHEAST CORNER OF TRACT 2 OF SAID BILTMORE GARDENS AND THE SOUTH RIGHT OF WAY LINE OF SAID POTOMAC AVENUE; THENCE RUN NORTH 69'24'52" WEST ALONG SAID SOUTH RIGHT OF WAY LINE, A DISTANCE OF 690.58 FEET TO THE NORTHWEST CORNER OF TRACT 15 OF SAID BILTMORE GARDENS AND THE EAST RIGHT OF WAY LINE OF LOREE STREET (LEHIGH AVE. BY SAID PLAT), A 60.00 FOOT PLATTED RIGHT OF WAY, AS SHOWN ON SAID PLAT OF BILTMORE GARDENS; THENCE RUN NORTH 20'42'19" EAST ALONG SAID EAST RIGHT OF WAY LINE, A DISTANCE OF 50.00 FEET TO THE POINT OF BEGINNING.

CONTAINING 34,526 SQUARE FEET (0.793 ACRES) MORE OR LESS.

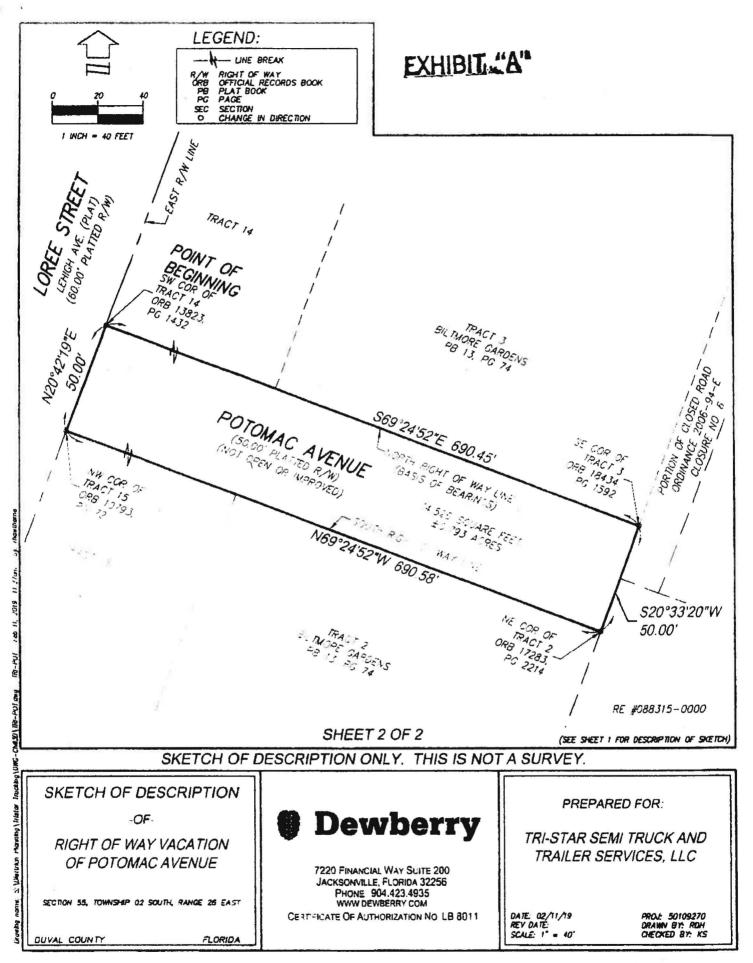
SKETCH NOTES:

2018

Feb 11,

S Voleter

- . BEARINGS SHOWN HEREON ARE BASED ON THE FLORIDA STATE PLANE COORDINATE SYSTEM, EAST ZONE, NORTH AMERICAN DATUM OF 1983, 2011 ADJUSTMENT, AS DERIVED FROM THE TRIMBLE VIRTUAL REFERENCE STATION NETWORK. AS A REFERENCE FOR THIS SKETCH, THE NORTH RIGHT OF WAY LINE OF POTOMAC AVENUE HAS A BEARING OF SOUTH 69'24'52" EAST.
- 2. LANDS SHOWN HEREON WERE NOT ABSTRACTED FOR RIGHTS-OF-WAY, EASEMENTS, OWNERSHIP, ADJOINERS OR OTHER INSTRUMENTS OF RECORD.
- 3. THIS SKETCH MEETS THE APPLICABLE "STANDARDS OF PRACTICE" AS SET FORTH BY THE FLORIDA BOARD OF PROFESSIONAL SURVEYORS AND MAPPERS IN RULE 5,17.050-.052, FLORIDA ADMINISTRATIVE CODE.
- 4. THIS IS NOT A BOUNDARY SURVEY.
- 5. ADDITIONS OR DELETIONS TO THIS SKETCH BY OTHER THAN THE SIGNING PARTY OR PARTIES IS PROHIBITED WITHOUT THE WRITTEN CONSENT OF THE SIGNING PARTY OR PARTIES.



HOLD HARMLESS COVENANT

This Hold Harmless Covenant is hereby granted this _____ day of ______, 2019, by TRI-STAR SEMI TRUCK & TRAILER SERVICES, LLC, whose address is 2727 Edgewood Avenue North, Jacksonville, FL 32254 in favor of the CITY OF JACKSONVILLE, a Municipal Corporation, whose mailing address is 117 Duval Street West, Jacksonville, FL 32202 (City).

IN CONSIDERATION for the closure and abandonment of certain rights-of-way, by CITY ORDINANCE _______, a copy of which is attached hereto and incorporated by reference, located in Council District 10 and established by plat recorded in Plat Book 13, Page 74 of the Official Public Records of Duval County, Florida.

TRI-STAR SEMI TRUCK & TRAILER SERVICES, LLC, the Applicant and Grantor, its successors and assigns, will hold harmless, indemnify, and defend **CITY OF JACKSONVILLE**, its members, officials, officers, employees, and agents against any claim, action, loss, damage, injury, liability, cost and expense of whatever kind or nature (including, but not by way of limitation, attorney fees and court costs) arising out of injury (whether mental or corporeal) to persons, including death, or damage to property, arising out of or incidental to the use of the abandoned right-of-way areas, more particularly described in **Exhibit "A,"** attached hereto, including but not limited to such injuries or damages resulting from flooding or erosion. This **Hold Harmless Covenant** shall run with the real property described in **Exhibit "A."** The adjacent property owner(s) who acquire the Property as a result of the abandonment shall be responsible for maintaining the Property.

Furthermore, the Property shall remain totally unobstructed by any permanent improvements that may impede the use by the City, JEA or other utility companies of their reserved easement rights under the provisions of the reserved easement. The construction of driveways and the installation of fences, hedges, and landscaping is permissible but subject to removal or damage by the City or JEA at the expense of the Applicant, its successors and assigns, for any repairs to or replacement of the improvements. Applicant, its successors and assigns, indemnify, defend, and hold City, JEA or other utility companies harmless from, any and all loss, damage, action, claim, suit, judgment, cost, or expense for injury to persons (including death) or damage to property and improvements (including destruction), in any manner resulting from or arising out of the installation, replacement, maintenance or failure to maintain, use, existences, or removal of any improvements placed within the easement area by Applicant, its successors and assigns, and the City's or JEA's exercise of their rights in the reserved easement.

GRANTOR: TRI-STAR SEMI TRUCK & TR SERVICES, LLC	AILER
(Sign)	
(Print)	
Its Managing Member	
day of	, 20
, Managing Member, on be	half of TRI-
as identifi	cation.
	TRI-STAR SEMI TRUCK & TR SERVICES, LLC (Sign) (Print) Its Managing Member

NOTARY PUBLIC State of Florida

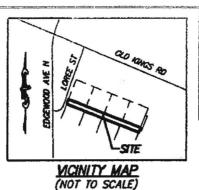


EXHIBIT "A"

LEGAL DESCRIPTION:

. .

A PORTION OF POTOMAC AVENUE, A PLATTED 50.00 FOOT RIGHT OF WAY, BILTMORE GARDENS, ACCORDING TO THE PLAT THEREOF, AS RECORDED IN PLAT BOOK 13, PAGE 74, OF THE PUBLIC RECORDS OF DUVAL COUNTY, FLORIDA IN SECTION 55, TOWNSHIP 2 SOUTH, RANGE 26 EAST AND BEING MORE PARTICULARLY DESCRIBED AS FOLLOWS:

BEGIN AT THE SOUTHWEST CORNER OF TRACT 14 OF SAID BILTMORE GARDENS; THENCE RUN SOUTH 69'24'52" EAST ALONG THE NORTH RIGHT OF WAY LINE OF SAID POTOMAC AVENUE, AS SHOWN ON SAID PLAT OF BILTMORE GARDENS, A DISTANCE OF 690.45 FEET TO THE SOUTHEAST CORNER OF TRACT 3 OF SAID BILTMORE GARDENS; THENCE RUN SOUTH 20'33'20" WEST, A DISTANCE OF 50.00 FEET TO THE NORTHEAST CORNER OF TRACT 2 OF SAID BILTMORE GARDENS AND THE SOUTH RIGHT OF WAY LINE OF SAID POTOMAC AVENUE; THENCE RUN NORTH 69'24'52" WEST ALONG SAID SOUTH RIGHT OF WAY LINE, A DISTANCE OF 690.58 FEET TO THE NORTHWEST CORNER OF TRACT 15 OF SAID BILTMORE GARDENS AND THE EAST RIGHT OF WAY LINE OF LOREE STREET (LEHIGH AVE. BY SAID PLAT), A 60.00 FOOT PLATTED RIGHT OF WAY, AS SHOWN ON SAID PLAT OF BILTMORE GARDENS; THENCE RUN NORTH 20'42'19" EAST ALONG SAID EAST RIGHT OF WAY LINE, A DISTANCE OF BILTMORE RUN NORTH 20'42'19" EAST ALONG SAID EAST RIGHT OF WAY LINE, A DISTANCE OF BILTMORE RUN

CONTAINING 34,526 SQUARE FEET (0.793 ACRES) NORE OR LESS.

SKETCH NOTES:

undurthu

5

11-23011

Feb 11, 2019

IN-PUL

Inching (Diric-Childty) IR-POI.day

Planning / Intelor

S VDMetrich

- BEARINGS SHOWN HEREON ARE BASED ON THE FLORIDA STATE PLANE COORDINATE SYSTEM, EAST ZONE, NORTH AMERICAN DATUM OF 1983, 2011 ADJUSTMENT, AS DERIVED FROM THE TRIMBLE VIRTUAL REFERENCE STATION NETWORK. AS A REFERENCE FOR THIS SKETCH, THE NORTH RIGHT OF WAY LINE OF POTOMAC AVENUE HAS A BEARING OF SOUTH 69'24'52" EAST.
- 2. LANDS SHOWN HEREON WERE NOT ABSTRACTED FOR RIGHTS-OF-WAY, EASEMENTS, OWNERSHIP, ADJOINERS OR OTHER INSTRUMENTS OF RECORD.
- 3. THIS SKETCH MEETS THE APPLICABLE "STANDARDS OF PRACTICE" AS SET FORTH BY THE FLORIDA BOARD OF PROFESSIONAL SURVEYORS AND MAPPERS IN RULE 3.17.050-.052, FLORIDA ADMINISTRATIVE CODE,
- 4. THIS IS NOT A BOUNDARY SURVEY.
- 5. ADDITIONS OR DELETIONS TO THIS SKETCH BY OTHER THAN THE SIGNING PARTY OR PARTIES IS PROHIBITED WITHOUT THE WRITTEN CONSENT OF THE SIGNING PARTY OR PARTIES.

KURT STAFFLINGER PROFESSIONAL SURVEYOR & MAPPER LICENSE NUMBER LS 5496 NOT VALD WITHOUT THE SIGNATURE AND THE ORIGINAL R FLORIDA LICENSED SURVEYOR AND MAPPER	AISED SEAL OF A SHEET 1 OF 2		3 + 4 + 1) 2 For sietch of description)	
SKETCH OF DESCRIPTION ONLY. THIS IS NOT A SURVEY.				
SKETCH OF DESCRIPTION -OF- RIGHT OF WAY VACATION OF POTOMAC AVENUE SECTION 35, TOMMESMEP 02 SOUTH, RANGE 28 EAST DUVAL COUNTY PLORIDA	Devaberry 7220 Financial Way Suite 200 Jacksonville, Florida 32256 Phone: 904.423.4935 WWW.Dewberry.com Certificate of Authorization No. LB 8011	TRI-STAR S	ARED FOR: EMI TRUCK AND SERVICES, LLC PROJ: SOIG8270 DRAWN DT: ROH CHECKED BT: KS	

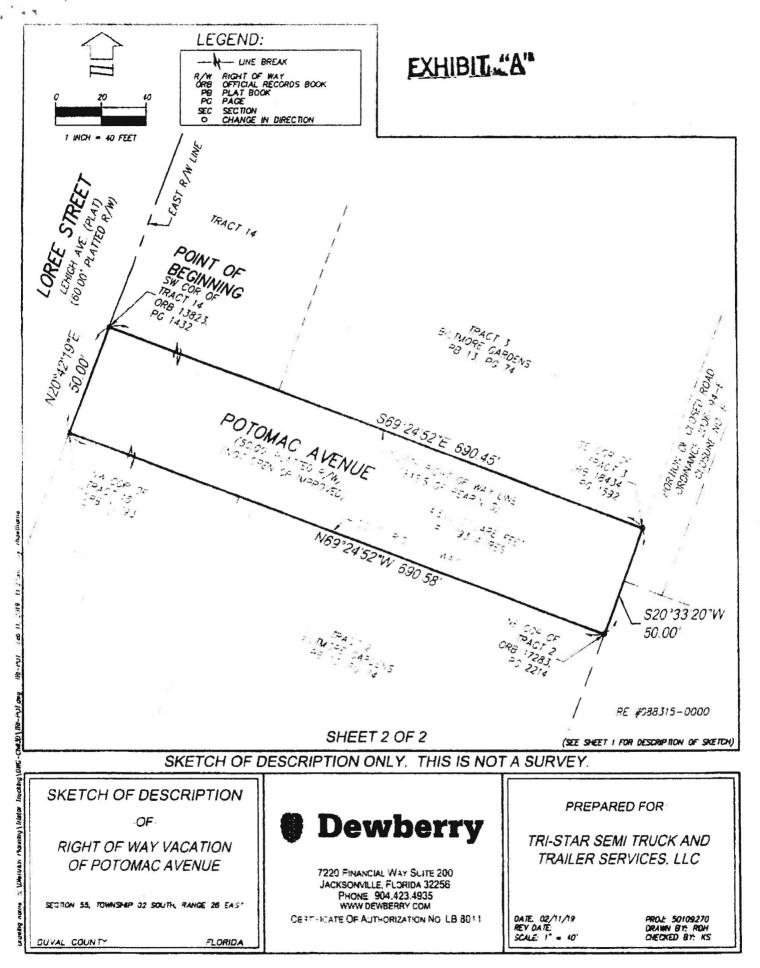


Exhibit 2 Page 3 of 3