Date Submitted, 24 (earlier submit)  Date Filed: 2/24/24
Date Filed: 3/27/24

Application Number:	-24-05
Public Hearing:	

## **Application for Sign Waiver**

City of Jacksonville, Florida Planning and Development Department

Please type or print in ink. Instructions regarding the completion and submittal of this application are located at the end of this form. For additional information, please contact the Planning and Development Department at (904) 255-7865.

For Official	al Use Only
Current Zoning District: D 2022-015/-E	Current Land Use Category: NC
Council District:	Planning District: 3
Previous Zoning Applications Filed (provide applicati	ion numbers): none found
The contract of the contract o	1301
Notice of Violation(s): none found	4
Neighborhood Associations: Greater Hood	d Road Comm. Assoc.
Overlay: NONE	
LUZ Public Hearing Date:	City Council Public Hearing Date:
Number of Signs to Post: 2 Amount of Fee	# 1.222 Zoning Asst. Initials:
PROPERTY INFORMATION	
1. Complete Property Address:	2. Real Estate Number:
1. Complete Property Address: 10951 019 St. AUGUSTING Rd. 1018(1011) 11 B 2257	155665-0000
3. Land Area (Acres):	4. Date Lot was Recorded:
.63	1/16/1986
5. Property Located Between Streets:	6. Utility Services Provider:
Winderpark Ct a	City Water / City Sewer
Losco Rel	Well / Septic

Page 1 of 6

PLANNING AND DEVELOPMENT DEPARTMENT

214 N. Hogan Street, Suite 300

Jacksonville, FL 32202 Phone: 904.255.7800 Fax: 904.255.7884

www.coj.net

tofeet (maximum request 20% or 5 ft. in
66.1310, no waiver shall be granted which would permit a
rict.
sq. ft. to sq. ft. (maximum request 25% or
(not to exceed maximum square feet allowed)
external to internal lighting
external to internal lighting to feet (less than 1 ft. may be granted
tha & poola LLC
is transferred with the property.
A
ate sheet if more than one owner)
11. E-mail:
13. Preferred Telephone:
904-923-5129
owner)
15. E-mail:
KVAVNETAYIOVIGNCO.COM
17. Preferred Telephone:
904-396-4652
10 10 10 10 10 10 10 10 10 10 10 10 10

Page 2 of 6

PLANNING AND DEVELOPMENT DEPARTMENT 214 N. Hogan Street, Suite 300 Jacksonville, FL 32202 Phone: 904.255.7800 Fax: 904.255.7884 www.coj.net

#### **CRITERIA**

Section 656.1310, Ordinance Code, sets forth procedures and criteria for evaluating waivers of the Part 13 sign regulations. Section 656.1302 of the Ordinance Code defines a sign as "a painting, structure, projected image or device which is placed, erected, constructed or maintained on or in the ground or water, or on or outside of an enclosed building, boat, ship, vessel or other object or structure or affixed or painted on or inside an exterior window of a building for the purpose of display, information, advertisement or attraction of the attention of persons, including posters, pictures, pictorial or reading matter and a letter, word, model, device or representation used in the nature of an advertisement, announcement, attraction or direction."

Section 656.133(c)1 through 10, Ordinance Code, provides that, with respect to action upon Applications for Sign Waivers, the City Council shall grant a waiver only if substantial competent evidence exists to support a positive finding based on each of the following criteria as applicable:

- Will the effect of the sign waiver be compatible with the existing contiguous signage or zoning and consistent with the general character of the area considering population, density, scale, and orientation of the structures in the area?
- 2. Would the result detract from the specific intent of the zoning ordinance by promoting the continued existence of nonconforming signs that exist in the vicinity?
- 3. Could the effect of the proposed waiver diminish property values in, or negatively alter the aesthetic character of the area surrounding the site, and could such waiver substantially interfere with or injure the rights of others whose property would be affected by the same?
- 4. Would the waiver have a detrimental effect on vehicular traffic or parking conditions, or result in the creation of objectionable or excessive light, glare, shadows or other effects, taking into account existing uses and zoning in the vicinity?
- 5. Is the proposed waiver detrimental to the public health, safety or welfare, or could such waiver result in additional public expense, creation of nuisances, or cause conflict with any other applicable law?
- 6. Does the subject property exhibit specific physical limitations or characteristics, which would be unique to the site and which would make imposition of the strict letter of the regulation unduly burdensome?
- 7. Is the request based exclusively upon a desire to reduce the costs associated with compliance and is the request the minimum necessary to obtain a reasonable communication of one's message?
- 8. Is the request the result of a violation that has existed for a considerable length of time without receiving a citation and if so, is the violation that exists a result of construction that occurred prior to the applicant's acquiring the property, not being a direct result of the actions of the current owner?
- 9. Does the request accomplish a compelling public interest such as, for example, furthering the preservation of natural resources by saving a tree or trees?
- 10. Would strict compliance with the regulation create a substantial financial burden when considering the cost of compliance?

#### Page 3 of 6

214 N. Hogan Street, Suite 300 Jacksonville, FL 32202 Phone: 904.255.7800 Fax: 904.255.7884 www.coj.net

18. Given the above definition of a "sign" and the aforementioned criteria by which the request will be
reviewed against, please describe the reason that the waiver is being sought. Provide as much
information as you can; you may attach a separate sheet if necessary. Please note that failure by the
applicant to adequately substantiate the need for the request and to meet the criteria set forth may
result in a denial.
see attached
000 0111001.001

## Page 4 of 6

PLANNING AND DEVELOPMENT DEPARTMENT
214 N. Hogan Street, Suite 300 Jacksonville, FL 32202 Phone: 904.255.7800 Fax: 904.255.7884 www.coj.net

The property located at 10951 Old St Augustine Rd has utility easements located on the North and South sides of the property. We tried to seek a JEA hold harmless agreement to place the monument sign right outside of the easement on the North end, however there is a force main that runs to the back of the property to service the Townhomes located behind the subject property. We were not able to meet the distance JEA requires the sign to be from that force main due to the driveway and the ravine that runs to a creek. The ravine further limits the location of the sign as there is not much flat area. We could seek a hold harmless for the South end of the property, but placing the sign on that end would be frivolous. There is a large amount of foliage that would block the sign as well as the entrance sign for the Townhomes.

Therefore, the best location for the sign is approximately 20 feet to the right of the entry drive. From the property line to the back of curb is 10 feet. The proposed sign is 7'-6" wide so a 2-foot setback would be necessary to accommodate the sign. There would be no issues with sight visibility for cars entering and exiting. Furthermore, it would be beneficial to vehicular traffic as the property is located on such a busy road. The visibility of the sign at the proposed location would allow oncoming traffic to safely identify the business before they are right at it to prevent anyone from slamming on their brakes to enter the site.

	ΑΤ	TACHMENTS
	The	Tollswing attachments must accompany each copy of the application.  Survey
1		Site Plan – two (2) copies on 8 ½ x 11 and two (2) copies on 11 x 17 or larger
	V	Property Ownership Affidavit (Exhibit A)
	V	Agent Authorization if application is made by any person other than the property owner (Exhibit B)
4	F	Legal Description – may be written as either lot and block, or metes and bounds (Exhibit 1)
	V	Proof of property ownership – may be print-out of property appraiser record card if individual
		owner, <a href="http://apps.coi.net/pao-propertySearch/Basic/Search.aspx">http://apps.coi.net/pao-propertySearch/Basic/Search.aspx</a> , or print-out of entry from the
		Florida Department of State Division of Corporations if a corporate owner,
		http://search.sunbiz.org/Inquiry/CorporationSearch/ByName.
		Photographs of sign structure showing nonconforming nature and physical impediments to
		compliance.
-		If waiver is based on economic hardship, applicant must submit the following:
		Two (2) estimates from licensed contractors stating the cost of bringing the sign structure into
		compliance; and
		Any other information the applicant wished to have considered in connection to the waiver
		request.

FILING FEES  *Applications filed to correct existing	zoning violations are subject	to a double fee.
Base Fee	Public Notices	Advertisement
Residential Districts: \$1,161.00	\$7.00 per Addressee	Billed directly to owner/agent
Non-residential Districts: \$1.173.00		

<u>NOTE:</u> City Council may, as a condition of the waiver, specify a time period within which the sign structure shall be required to conform to the requirements of the City's sign regulations.

Page 5 of 6

PLANNING AND DEVELOPMENT DEPARTMENT

214 N. Hogan Street, Suite 300 Jacksonville, FL 32202 Phone: 904.255.7800 Fax: 904.255.7884 www.coj.net

#### **AUTHORIZATION**

Please review your application. No application will be accepted until all of the requested information has been supplied and the required fee has been paid. The acceptance of an application as being complete does not guarantee its approval by the City Council. The owner and/or authorized agent must be present at the public hearing.

The required public notice signs must be posted on the property within five (5) working days after the filing of this application. Sign(s) must remain posted and maintained until a final determination has been made on the application.

<u>I hereby certify that I have read and understand</u> the information contained in this application, that I am the owner or authorized agent for the owner with authority to make this application, and that all of the information contained in this application, including the attachments, is true and correct to the best of my knowledge.

ent (if different than owner)	
horization letter is required if the nade by any person other than the	

### SUBMITTAL

This application must be typed or printed in ink and submitted along with three (3) copies for a total of four (4) applications. Each application must include all required attachments.

## Submit applications to:

Planning and Development Department, Zoning Section 214 North Hogan Street, 2<sup>nd</sup> Floor Jacksonville, Florida 32202 (904) 255-8300

Page 6 of 6

PLANNING AND DEVELOPMENT DEPARTMENT 214 N. Hogan Street, Suite 300 Jacksonville, FL 32202 Phone: 904.255.7800 Fax: 904.255.7884

www.coj.net

#### **EXHIBIT A**

## Property Ownership Affidavit - Limited Liability Company (LLC)

Date: 01/31/2024	
City of Jacksonville Planning and Development Department 214 North Hogan Street, Suite 300, Jacksonville, Florida 32202	nt
Re: Property Owner Affidavit for the f Address: 10951 Old Saint Augustine Rd Jack	following site location in Jacksonville, Florida: sonville RE#(s): 155665-000
To Whom it May Concern:	•
Alisha & Pooja LLC	as Managing Member of
Alisha & Pooja LLC	, a Limited Liability Company organized under the laws of the
state of Florida hereby cer	tify that said LLC is the Owner of the property described in Exhibit
I in connection with filing application( Planning and Development Department	s) for A M. M. M. M. W. submitted to the Jacksonville
	it. 0
(signature)	
(print name) Atul Patel	
shown through a printout from sunbiz.org	that signatory is an authorized representative of the LLC. This may be showing that the person is either a "sole member" or a "managing ed through a resolution, power of attorney, etc.
STATE OF FLORIDA	
COUNTY OF DUVAL	
Sworn to and subscribed and subscrib	d acknowledged before me this 3/ day of Aful Takel as Alisia + Taya a Limited Liability
Company, who is personally known	to me or who has produced
as identification and who took an o	áth.
	theel .
	(Signature of NOTARY PUBLIC)
KATHERINE FORD Notary Public - State of Florida	Kothesine Ford
Commission # HH 337675 My Comm. Expires Mar 30, 2027	(Printed name of NOTARY PUBLIC)
Bonded through National Hotary Assn.	State of Florida at Large.
	My commission expires: $3/30/2077$
	r

G:\JOINT\Applications\Exhibits\Ownership AffidavitForm LLC.docx

## EXHIBIT B

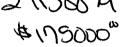
## Agent Authorization – Limited Liability Company (LLC)

Date: 01/31/2024		
City of Jacksonville Planning and Development Departme 214 North Hogan Street, Suite 300, Jacksonville, Florida 32202	ent	
Re: Agent Authorization for the follow Address: 10951 Old Saint Augustine Rd Ja	wing site location in Jacksonville, Florida: acksonville RE#(s): 155005-000	
To Whom It May Concern:		
authorizes and empowers TAVIII with such authorization to file such	Atul Patel  a Limited Liability Company organized under at said LLC is the Owner of the property described in Experiment of the above referenced applications, papers, documents, requests and other a Jacksonville Planning and Development Department.	chibit 1. Said owner hereby ent to file application(s) for property and in connection
STATE OF FLORIDA COUNTY OF DUVAL		
Sworn to and subscribed an 20 24, by Alul Parel Produced	as identification and who took an oath.	of nown to me or who has
KATHERINE FORD Notary Public - State of Florida Commission # HH 337675 My Comm. Expires Mar 30, 2027 Bonded through National Notary Assn.	(Signature of NOTARY PUBLIC)  Katherine Ford  (Printed name of NOTARY PUBLIC)  State of Florida at Large.  My commission expires: 3/30/2027	_

G:\JOINT\Applications\Exhibits\Agent Authorization Form LLC.docx

Doc # 2022244346, OR BK 20443 Page 2453, Number Pages: 3, Recorded 09/23/2022 08:05 AM, JODY PHILLIPS CLERK CIRCUIT COURT DUVAL COUNTY RECORDING \$27.00 DEED DOC ST \$1225.00

Prepared by and Return to: Lawrence V. Ansbacher, Esquire Ansbacher, Schneider & Trager, P.A. 5150 Belfort Road, Building 100 Jacksonville, Florida 32256



#### **SPECIAL WARRANTY DEED**

1. Grantor's name and address is:

DONNA HELMING, a married person, as to an undivided one-half interest; and

PAM, L.L.C., a Florida limited liability company

c/o 3733 West University Boulevard, Suite 204 Jacksonville. FL 32217

Grantee's name and address is:

ALISHA & POOJA, LLC, a Florida limited liability company

7545 Centurion Parkway, Suite 204 Jacksonville, FL 32256

The terms Grantor and Grantee shall be non-gender specific, singular or plural, as the context permits or requires, and include heirs, personal representatives, successors or assigns where applicable and permitted.

3. The real property ("Property") conveyed hereby is described as follows:

See Exhibit A attached hereto and by reference made a part hereof; together with all appurtenances belonging to or benefiting such property.

The Property Appraiser's Parcel Identification Number is <u>155665-0000</u>.

- 4. Grantor for good and valuable consideration plus the sum of \$10.00 the receipt whereof is hereby acknowledged, hereby grants, bargains, sells and conveys to Grantee the Property to have and to hold in fee simple forever.
- 5. Grantor fully warrants title to the Property and will defend the same against the lawful claims of all persons whomsoever claiming by, through or under Grantor, but not otherwise, except for(i) taxes subsequent to December 31, 2021; and (ii) covenants, reservations, restrictions and easements of record, if any, with reference hereto not serving to reimpose the same.
- 6. Grantor, Donna Helming, represents and warrants that the Property does not constitute nor is adjacent to the homestead or residence of such Grantor or a member of such Grantor's family

(Signatures appear on following page)

160113.F.02 Special Warranty Deed Last saved: 22/09/13 2:48 PM 1<sup>st</sup> Witness: Print Name:

2<sup>nd</sup> Witness: VRENCE ANSBACHER Print Name: 1st Witness: PAM, L.L.C., A Florida Limited Liability Company Print Name: CHERYLE, SASSARD 2<sup>nd</sup> Witness: LAWRENCE ANSBACHER Print Name: STATE OF FLORIDA COUNTY OF DUVAL The foregoing instrument was witnessed and acknowledged before me by means of ( $\checkmark$ ) physical presence or ( ) online notarization this  $15^{h_1}$  day of September, 2022 by Donna Helming, a married person, (√) who is personally known to me or ( ) who has produced (Florida Driver's License) as identification. LAWRENCE V. ANSBACHER Notary Public, State of Florida MY COMMISSION # GG 943955 My Commission Expires: EXPIRES: January 28, 2024 **Bonded Thru Notary Public Underwriters** 

CHERYL E. SASSARD
MY COMMISSION # HH 005958
EXPIRES: June 6, 2024
Bonded Thru Notary Public Underwriters

(Florida Driver's

STATE OF FLORIDA COUNTY OF DUVAL

icense) as identification...

Notary Public, State of Florida My Commission Expires:

personally known to me or ( ) who has produced

The foregoing instrument was witnessed and acknowledged before me by means of ( physical presence or ( ) online notarization this day of September, 2022 by Pamela J. Newey, Manager of PAM, L.LC., a Florida limited liability company, on behalf of such company, ( ) who is

#### **EXHIBIT A**

A PART OF GOVERNMENT LOTS 3 AND 4, SECTION 9, TOWNSHIP 4 SOUTH, RANGE 27 EAST, DUVAL COUNTY, FLORIDA BEING MORE PARTICULARLY DESCRIBED AS FOLLOWS:

BEGIN AT THE SOUTHWEST CORNER OF THE SOUTHEAST 1/4 OF THE SOUTHWEST 1/4 OF SECTION 4. ALSO BEING IN THE SOUTHEAST CORNER OF THOSE LANDS DESCRIBED AND RECORDED IN OFFICIAL RECORDS VOLUME 693, PAGE 589 OF THE CURRENT PUBLIC RECORDS OF SAID COUNTY: THENCE SOUTH 00 DEGREES 24 MINUTES 32 SECONDS EAST ALONG A SOUTHERLY PROLONGATION OF THE EASTERLY LINE OF SAID LANDS DESCRIBED IN OFFICIAL RECORDS VOLUME 693, PAGE 589, A DISTANCE OF 60.00 FEET; THENCE NORTH 89 DEGREES 17 MINUTES 07 SECONDS EAST, A DISTANCE OF 8.00 FEET; THENCE SOUTH 00 DEGREES 24 MINUTES 32 SECONDS EAST A DISTANCE OF 23.64 FEET TO THE POINT OF CURVE OF A CURVE CONCAVE NORTHWESTERLY AND HAVING A RADIUS OF 91.00 FEET: THENCE SOUTHWESTERLY ALONG THE ARC OF SAID CURVE AN ARC DISTANCE OF 123.82 FEET, SAID ARC BEING SUBTENDED BY A CHORD BEARING OF SOUTH 38 DEGREES 34 MINUTES 20 SECONDS WEST AND A CHORD DISTANCE OF 114.49 FEET TO THE POINT OF TANGENCY OF SAID CURVE: THENCE SOUTH 77 DEGREES 33 MINUTES 11 SECONDS WEST A DISTANCE OF 75.26 FEET TO AN INTERSECTION WITH THE EASTERLY RIGHT OF WAY LINE OF OLD ST. AUGUSTINE ROAD, SAID POINT LYING ON A CURVE CONCAVE SOUTHWESTERLY AND HAVING A RADIUS OF 2914.83 FEET: THENCE NORTHWESTERLY ALONG SAID EASTERLY RIGHT OF WAY LINE AND ALONG THE ARC OF SAID CURVE AN ARC DISTANCE OF 194.04 FEET, SAID ARC BEING SUBTENDED BY A CHORD BEARING OF NORTH 15 DEGREES 31 MINUTES 27 SECONDS WEST AND A CHORD DISTANCE OF 194.01 FEET TO A POINT; THENCE LEAVING SAID EASTERLY RIGHT OF WAY LINE, NORTH 89 DEGREES 17 MINUTES 07 SECONDS EAST, ALONG THE SOUTHERLY LINE OF SAID LANDS DESCRIBED IN OFFICIAL RECORDS VOLUME 693, PAGE 589, A DISTANCE OF 188.22 FEET TO THE POINT OF BEGINNING.

#### **Primary Site Address** 0 OLD ST AUGUSTINE RD Jacksonville FL 32257

#### **0 OLD ST AUGUSTINE RD**

Property Detail		
RE#	155665-0000	
Tax District	GS	
Property Use	1000 Vacant Comm	
# of Buildings	0	
Legal Desc.	For full legal description see Land & Legal section below	
Subdivision	00000 SECTION LAND	•
Total Area	28818	

The sale of this property may result in higher property taxes. For more information go to Save Our <u>Homes</u> and our <u>Property Tax Estimator</u>. 'In Progress' property values, exemptions and other supporting information on this page are part of the working tax roll and are subject to change. Certified values listed in the Value Summary are those certified in October, but may include any official changes made after certification Learn how the Property Appraiser's Office values property.

Value Description	2023 Certified	2024 In Progress
Value Method	CAMA	CAMA
Total Building Value	\$0.00	\$0.00
Extra Feature Value	\$0.00	\$0.00
Land Value (Market)	\$167,268.00	\$167,268.00
Land Value (Agric.)	\$0.00	\$0.00
Just (Market) Value	\$167,268.00	\$167,268.00
Assessed Value	\$167,268.00	\$167,268.00
Cap Diff/Portability Amt	\$0.00 / \$0.00	\$0.00 / \$0.00
Exemptions	\$0.00	See below
Taxable Value	\$167,268.00	See below

Taxable Values and Exemptions — In Progress

If there are no exemptions applicable to a taxing authority, the Taxable Value is the same as the Assessed Value listed above in the Value Summary box.

County/Municipal Taxable Value No applicable exemptions

SJRWMD/FIND Taxable Value No applicable exemptions

School Taxable Value No applicable exemptions

Sales History

Book/Page	Sale Date	Sale Price	Deed Instrument Type Code	Qualified/Unqualified	Vacant/Improved
20443-02453	9/14/2022	\$175,000.00	SW - Special Warranty	Qualified	Vacant
18802-00570	5/13/2019	\$100.00	WD - Warranty Deed	Unqualified	Vacant
07747-00731	7/9/1993	\$100.00	SW - Special Warranty	Unqualified	Vacant
07635-01660	7/9/1993	\$37,500.00	SW - Special Warranty	Unqualified	Improved
07293-00284	2/26/1992	\$171,300.00	QC - Quit Claim	Unqualified	Vacant
06904-01200	3/29/1990	\$100.00	WD - Warranty Deed	Unqualified	Vacant
06652-00961	12/31/1988	\$100.00	QC - Quit Claim	Unqualified	Vacant
06391-01447	8/17/1987	\$100.00	MS - Miscellaneous	Unqualified	Vacant
06073-01937	1/15/1986	\$2,850,000.00	WD - Warranty Deed	Unqualified	Improved
06073-01935	1/16/1986	\$100.00	QC - Quit Claim	Unqualified	Vacant

## Extra Features

No data found for this section

## Land & Legal

l	_anc	1								
ĺ	LN	<u>Code</u>	Use Description	Zoning Assessment	Front	Depth	Category	Land Units	Land Type	Land Value
ĺ	1	1000	COMMERCIAL	PUD	0.00	0.00	Common	27,878.00	Square Footage	\$167,268.00

1	Legal	<u> </u>	
Ì	LN	Legal Description	
j	1	09-4S-27E .640	
	2	PT GOVT LOTS 3,4 RECD	
	3	O/R 20443-2453	

Buildings \*

No data found for this section

2023 Notice of Proposed Property Taxes Notice (TRIM Notice)

Taxing District	Assessed Value	Exemptions	Taxable Value	e Last Year	Proposed	Rolled-back
Gen Govt Ex B&B	\$167,268.00	\$0.00	\$167,268.00	\$1,236.93	\$1,892.96	\$1,730.47
Public Schools: By State Law	\$167,268.00	\$0.00	\$167,268.00	\$353.69	\$532.41	\$490.80
By Local Board	\$167,268.00	\$0.00	\$167,268.00	\$245.70	\$376.02	\$340.96
FL Inland Navigation Dist.	\$167,268.00	\$0.00	\$167,268.00	\$3.50	\$4.82	\$4.82
Water Mgmt Dist. SJRWMD	\$167,268.00	\$0.00	\$167,268.00	\$21.58	\$29.99	\$29.99
School Board Voted	\$167,268.00	\$0.00	\$167,268.00	\$0.00	\$167.27	\$0.00
			Totals	\$1,861.40	\$3,003.47	\$2,597.04
Description	Just Value	Assessed Value	21	Exemptions	Taxable V	alue
Last Year	\$109,299.00	\$109,299.00		\$0.00	\$109,299.0	0
Current Year	\$167,268.00	\$167,268.00		\$0.00	\$167,268.0	0



Department of State / Division of Corporations / Search Records / Search by Entity Name /

## **Detail by Entity Name**

Florida Limited Liability Company ALISHA & POOJA, LLC

Filing Information

**Document Number** 

L12000086450

FEI/EIN Number

45-5608453

Date Filed

07/02/2012

State

FL

Status

ACTIVE

#### **Principal Address**

7545 Centurion Pkwy

Suite 204

JACKSONVILLE, FL 32256

Changed: 01/07/2017

#### Mailing Address

7545 CENTURION PARKWAY

**SUITE 204** 

JACKSONVILLE, FL 32256

#### Registered Agent Name & Address

PATEL, ATUL

7545 CENTURION PARKWAY

**SUITE 204** 

JACKSONVILLE, FL 32256

#### Authorized Person(s) Detail

Name & Address

Title MGRM


Patel, Atul


7545 Centurion Pkwy Ste 204

suite 204

Jacksonville, FL 32256-4118


Title V.P






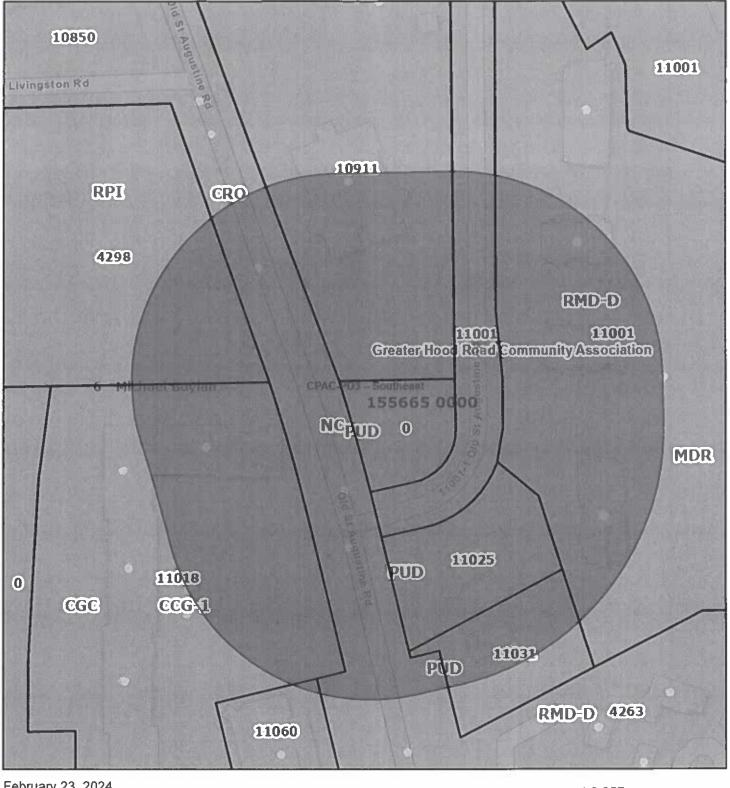


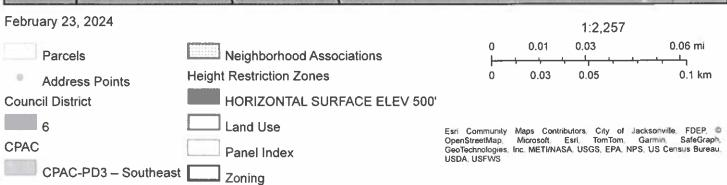






# Land Development Review





L	A	8	U	٥	E	F	6	I	_
-	RE	LNAME	LNAME2	MAIL_ADDR1	MAIL_ADOR2	MAIL_ADD MAIL_CITY	MAIL_CITY	MAII	MAIL MAIL ZIP
7	155665 0300	2 155665 0300 SOUTH COAST ENTERPRISES LLC		14125 ROBERT PARIS CT			CHANTILLY	۸	20151
m	155670 0000	3 155670 0000 SEVENTH DAY ADVENTISTS		351 S STATE RD 434			ALTAMONTE SPRI FL 32714	료	32714
4	4 155665 0230	MID AMERICA APARTMENTS LP		C/O MAA SCHINDLER 010063	6815 POPLAR AVE SUITE 500		GERMANTOWN TN 38138-3687	Z	38138-3687
ស	155672 0000	5 155672 0000 RIVER CITY EDU MANAGEMENT LLC		7565 BEACH BLVD			JACKSONVILLE	7	32216
φ	156418 0450	6 156418 0450 CVS 3923 FL LLC		C/O CVS CAREMARK CORPORATION	ONE CVS OR		WOONSOCKET	2	02895
^	155665 0050	7 155665 0050 WACHOVIA BANK N A		C/O THOMSON REUTERS	PO BOX 2609		CARLSBAD	S	92018-2609
∞	156418 0400	8 156418 0400 MANDARIN CENTRAL PLAZA LLC		200 RIVERSIDE AVE SUITE 5			JACKSONVILLE	교	32202
6		SOUTHEAST	JOANNE PARKER GRIFFIN	4222 LALOSA DR			JACKSONVILLE	교	32217
10		GREATER HOOD ROAD COMMUNITY ASSOCIATION JIM HILL	JIM HILL	5608 BLUE PACIFIC DR			JACKSONVILLE	교	32257

47 × 17 × 1 + 1 ce + 1 ce + 1 co + 1 ce + 1 co + 1