

Exhibit 1 Page 1 of 8





Exhibit 1 Page 2 of 8

SKETCH AND DESCRIPTION OF

A PORTION OF A 20 FOOT ALLEY, HENDRICKS SUBDIVISION OF HOMESTEAD TRACT SOUTH JACKSONVILLE, AS RECORDED IN PLAT BOOK 2, PAGE 8 OF THE PUBLIC RECORDS OF DUVAL COUNTY, FLORIDA; ALSO LYING IN SECTION 44, TOWNSHIP 2 SOUTH, RANGE 26 EAST, SAID DUVAL COUNTY, FLORIDA.

A PORTION OF A 20 FOOT ALLEY, HENDRICKS SUBDIVISION OF HOMESTEAD TRACT SOUTH JACKSONVILLE, AS RECORDED IN PLAT BOOK 2, PAGE 8 OF THE PUBLIC RECORDS OF DUVAL COUNTY, FLORIDA; ALSO LYING IN SECTION 44, TOWNSHIP 2 SOUTH, RANGE 26 EAST, SAID DUVAL COUNTY, FLORIDA; BEING MORE PARTICULARLY DESCRIBED AS FOLLOWS:

COMMENCING AT THE NORTHEAST CORNER OF LOT 5, HENDRICKS SUBDIVISION OF HOMESTEAD TRACT SOUTH JACKSONVILLE, AS RECORDED IN PLAT BOOK 2, PAGE 8 OF THE PUBLIC RECORDS OF DUVAL COUNTY, FLORIDA, SAID POINT ALSO LYING ON THE WESTERLY RIGHT OF WAY LINE OF HENDRICKS AVENUE (A 60 FOOT RIGHT OF WAY AS NOW ESTABLISHED), ALSO BEING A POINT ON THE SOUTH LINE OF A 20 FOOT ALLEY, SAID HENDRICKS SUBDIVISION OF HOMESTEAD TRACT SOUTH JACKSONVILLE; THENCE NORTH 89°46'14" WEST, ALONG SAID SOUTH LINE, A DISTANCE OF 127.23 FEET TO THE **POINT OF BEGINNING**; THENCE NORTH 89°46'14" WEST, CONTINUE ALONG SAID SOUTH LINE, A DISTANCE OF 17.90 FEET; THENCE NORTH 00°12'03" EAST, A DISTANCE OF 20.00 FEET; THENCE SOUTH 89°46'14" EAST, A DISTANCE OF 17.99 FEET TO THE NORTHERLY PROLONGATION OF THE EAST LINE OF THE WEST 18 FEET OF LOT 6, SAID HENDRICKS SUBDIVISION OF HOMESTEAD TRACT SOUTH JACKSONVILLE; THENCE SOUTH 00°27'28" WEST, ALONG SAID PROLONGATION AND ALONG SAID WEST LINE, A DISTANCE OF 20.00 FEET TO THE **POINT OF** BEGINNING.


CONTAINING 359 SQUARE FEET (0.01 ACRES), MORE OR LESS.

APROVED DESCRIPTION AGREES WITH MAP CITY ENGINEERS OFFICE TOPO/SURVEY BRANCH By_SCC Date 3/9/23

GENERAL NOTES:

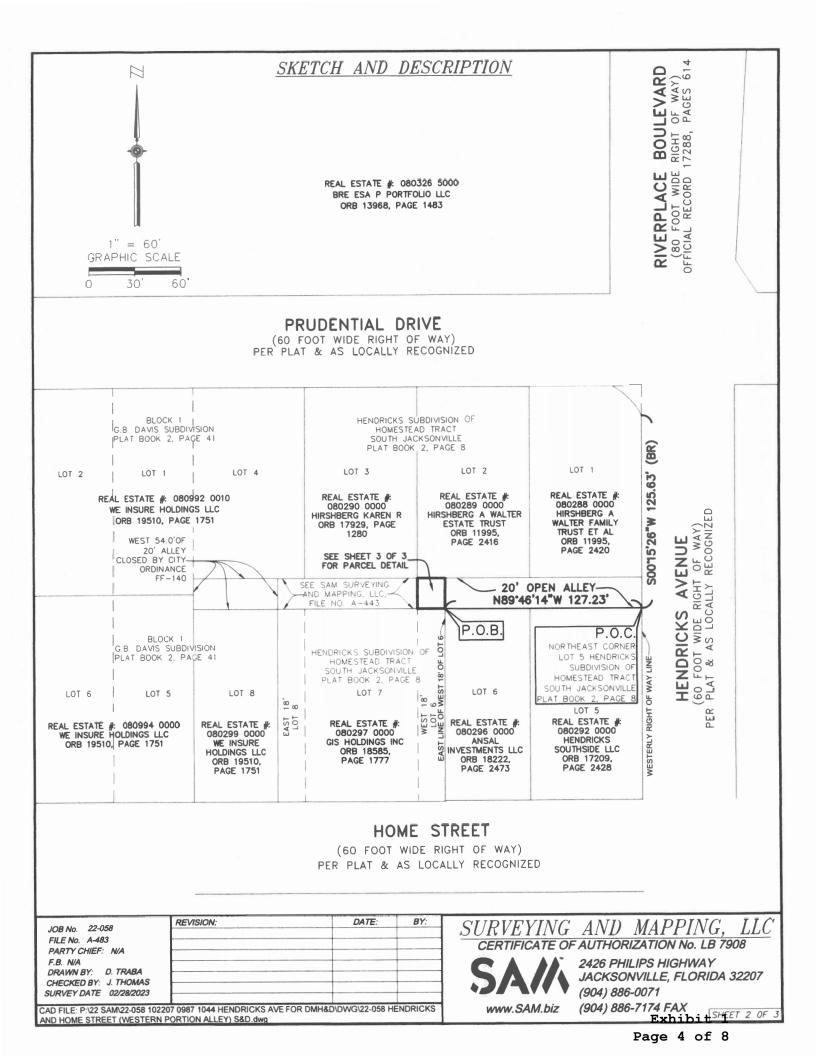
- BEARINGS SHOWN HEREON ARE BASED ON NORTH AMERICAN DATUM 1983/90 - STATE PLANE COORDINATES - FLORIDA EAST ZONE - U.S. FEET, 2011 ADJUSTMENT AND ARE REFERENCED TO THE WESTERLY RIGHT OF WAY LINE OF HENDRICKS AVENUE, BEING SOUTH 00°15'26" WEST.
- 2. THIS IS NOT A BOUNDARY SURVEY
- 3. THE PURPOSE OF THIS SKETCH IS TO DEPICT A PROPOSED AREAS AS SPECIFIED BY THE CLIENT.
- 4. ALL LOT AND RIGHT OF WAY INFORMATION DEPICTED HEREON IS BASED ON PROPOSED FUTURE DEVELOPMENT
- 5. IMPROVEMENTS, IF ANY, ARE NOT SHOWN.

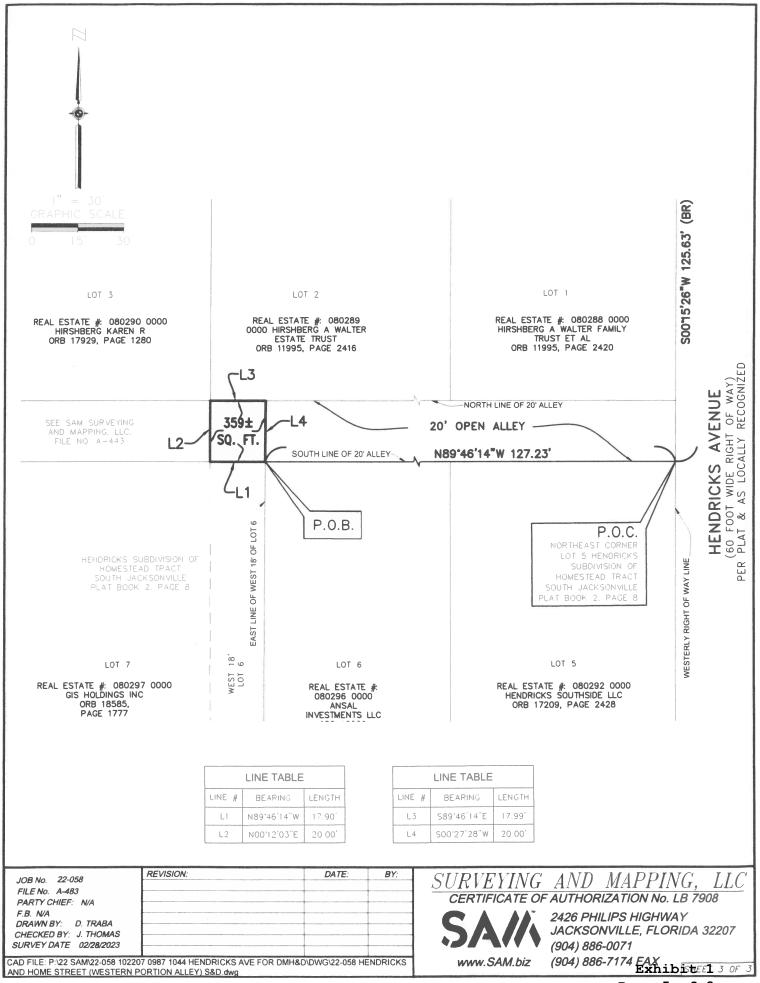
LEGEND						
ORB	OFFICIAL RECORD BOOK					
LLC	LIMITED LIABILITY COMPANY					
INC	INCORPORATION					
#	NUMBER					
(BR)	BEARING REFERENCE					
P.O.C.	POINT OF COMMENCEMENT					
P.O.B.	POINT OF BEGINNING					
SQ. FT.	SQUARE FEET					
NO.	NUMBER					



JOB No. 22-058	REVISION:	DATE:	BY:	SURVEYING AND MAPPING. LLC
FILE No. A-483				SURVEIING AND MAPPING, LLC
PARTY CHIEF: N/A				CERTIFICATE OF AUTHORIZATION No. LB 7908
F.B. NA				2426 PHILIPS HIGHWAY
DRAWN BY: D. TRABA				JACKSONVILLE, FLORIDA 32207
CHECKED BY: J. THOMAS SURVEY DATE 02/28/2023				(904) 886-0071
	1			
CAD FILE: P:\22 SAM\22-058 102	207 0987 1044 HENDRICKS AVE	E FOR DMH&D\DWG\22-058 HEN	DRICKS	www.SAM.biz (904) 886-7174 EAT i bit tert 1 05 7

CAD FILE: P:\22 SAM22-058 102207 0987 1044 HENDRICKS AVE FOR DMH&D\DWG\22-058 HENDRICKS AND HOME STREET (WESTERN PORTION ALLEY) S&D.dwg (904) 880-7174 Exhib Fage 3 of 8





Page 5 of 8

SKETCH AND DESCRIPTION OF

A PORTION OF A 20 FOOT 'ALLEY, HENDRICKS SUBDIVISION OF HOMESTEAD TRACT SOUTH JACKSONVILLE, AS RECORDED IN PLAT BOOK 2, PAGE 8 OF THE PUBLIC RECORDS OF DUVAL COUNTY, FLORIDA; ALSO LYING IN SECTION 44, TOWNSHIP 2 SOUTH, RANGE 26 EAST, SAID DUVAL COUNTY, FLORIDA.

A PORTION OF A 20 FOOT ALLEY, HENDRICKS SUBDIVISION OF HOMESTEAD TRACT SOUTH JACKSONVILLE, AS RECORDED IN PLAT BOOK 2, PAGE 8 OF THE PUBLIC RECORDS OF DUVAL COUNTY, FLORIDA; ALSO LYING IN SECTION 44. TOWNSHIP 2 SOUTH, RANGE 26 EAST, SAID DUVAL COUNTY, FLORIDA, BEING MORE PARTICULARLY DESCRIBED AS FOLLOWS:

COMMENCING AT THE NORTHEAST CORNER OF LOT 5, HENDRICKS SUBDIVISION OF HOMESTEAD TRACT SOUTH JACKSONVILLE, AS RECORDED IN PLAT BOOK 2, PAGE 8 OF THE PUBLIC RECORDS OF DUVAL COUNTY, FLORIDA, SAID POINT ALSO LYING ON THE WESTERLY RIGHT OF WAY LINE OF HENDRICKS AVENUE (A 60 FOOT RIGHT OF WAY AS NOW ESTABLISHED), ALSO BEING A POINT ON THE SOUTH LINE OF A 20 FOOT ALLEY, SAID HENDRICKS SUBDIVISION OF HOMESTEAD TRACT SOUTH JACKSONVILLE; THENCE NORTH 89°46'14" WEST, ALONG SAID SOUTH LINE, A DISTANCE OF 145.13 FEET TO THE POINT OF BEGINNING; THENCE NORTH 89°46'14" WEST, CONTINUE ALONG SAID SOUTH LINE, A DISTANCE OF 90.70 FEET TO THE NORTHERLY PROLONGATION OF THE WEST LINE OF THE EAST 18 FEET OF LOT 8, SAID HENDRICKS SUBDIVISION OF HOMESTEAD TRACT SOUTH JACKSONVILLE; THENCE NORTH 00°20'33" EAST, ALONG SAID PROLONGATION AND ALONG SAID WEST LINE, A DISTANCE OF 20.00 FEET TO THE NORTH LINE OF SAID 20 FOOT ALLEY; THENCE SOUTH 89°46'14" EAST, ALONG SAID NORTH LINE, A DISTANCE OF 90.65 FEET; THENCE SOUTH 00°12'03" WEST, A DISTANCE OF 20.00 FEET TO THE POINT OF BEGINNING.

CONTAINING 1813 SQUARE FEET (0.04 ACRES), MORE OR LESS.




GENERAL NOTES:

AND HOME STREET (LEFT PORTION ALLEY) S&D.dwg

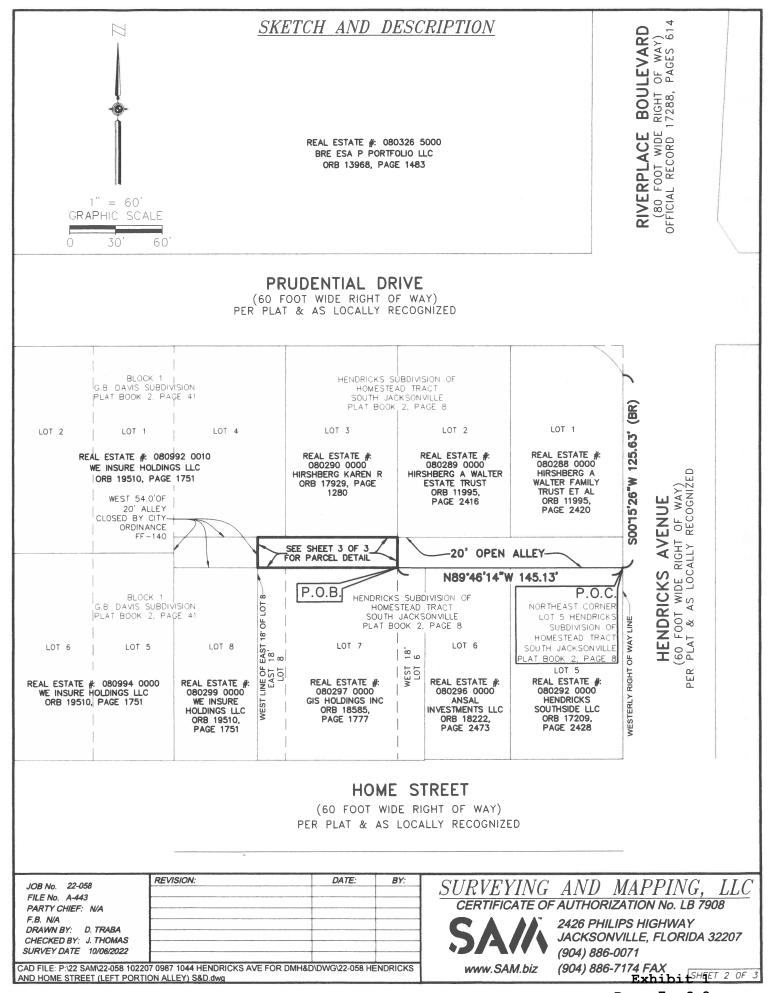
- 1. BEARINGS SHOWN HEREON ARE BASED ON NORTH AMERICAN DATUM 1983/90 - STATE PLANE COORDINATES - FLORIDA EAST ZONE - U.S. FEET, 2011 ADJUSTMENT AND ARE REFERENCED TO THE WESTERLY RIGHT OF WAY LINE OF HENDRICKS AVENUE, BEING SOUTH 00°15'26" WEST
- 2. THIS IS NOT A BOUNDARY SURVEY
- 3. THE PURPOSE OF THIS SKETCH IS TO DEPICT A PROPOSED AREAS AS SPECIFIED BY THE CLIENT
- 4. ALL LOT AND RIGHT OF WAY INFORMATION DEPICTED HEREON IS BASED ON PROPOSED FUTURE DEVELOPMENT
- 5. IMPROVEMENTS, IF ANY, ARE NOT SHOWN

	LEGEND
ORB	OFFICIAL RECORD BOOK
LLC	LIMITED LIABILITY COMPANY
INC	INCORPORATION
#	NUMBER
(BR)	BEARING REFERENCE
P.O.C.	POINT OF COMMENCEMENT
P.O.B.	POINT OF BEGINNING
SQ. FT.	SQUARE FEET



JOB No. 22-058 FILE No. A-443	REVISION:	DATE:	BY:	SURVEYING AND MAPPING,	
PARTY CHIEF: N/A				CERTIFICATE OF AUTHORIZATION No. LB 79	18
F.B. N/A DRAWN BY: D. TRABA CHECKED BY: J. THOMAS SURVEY DATE 10/08/2022	· · · · · · · · · · · · · · · · · · ·	· · · · · · · · · · · · · · · · · · ·		SAM 2426 PHILIPS HIGHWAY JACKSONVILLE, FLORIDA 3 (904) 886-0071	
CAD FILE: P:\22 SAM\22-058 102207 0987 1044 HENDRICKS AVE FOR DMH&D\DWG\22-058 HENDRICKS			www.SAM.biz (904) 886-7174 EAX 154/5	1 OF 3	

Page 6 of 8



Page 7 of 8

