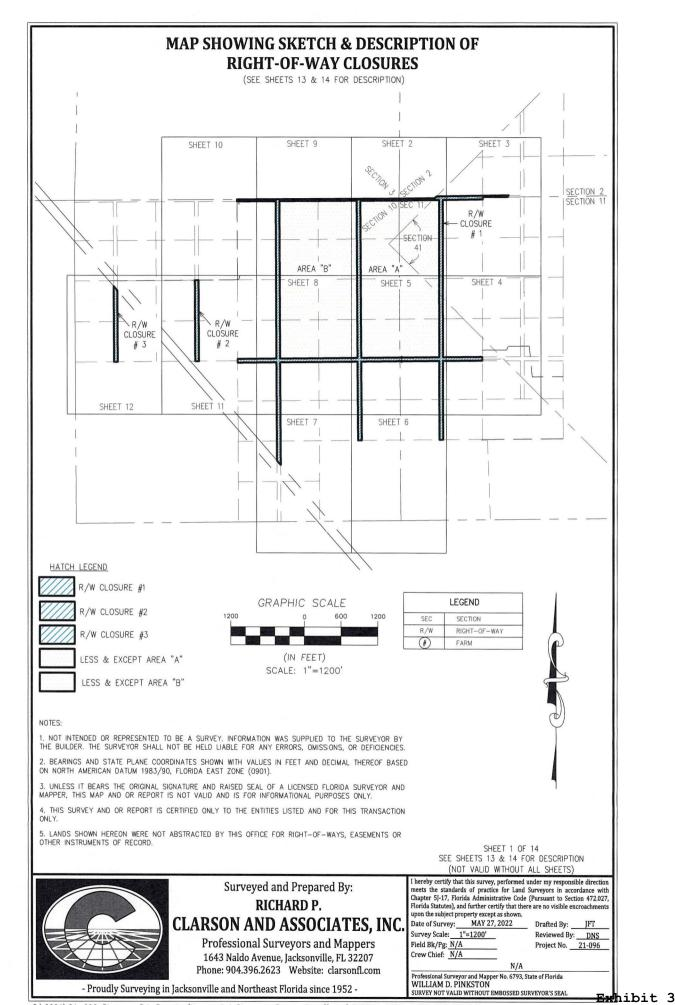
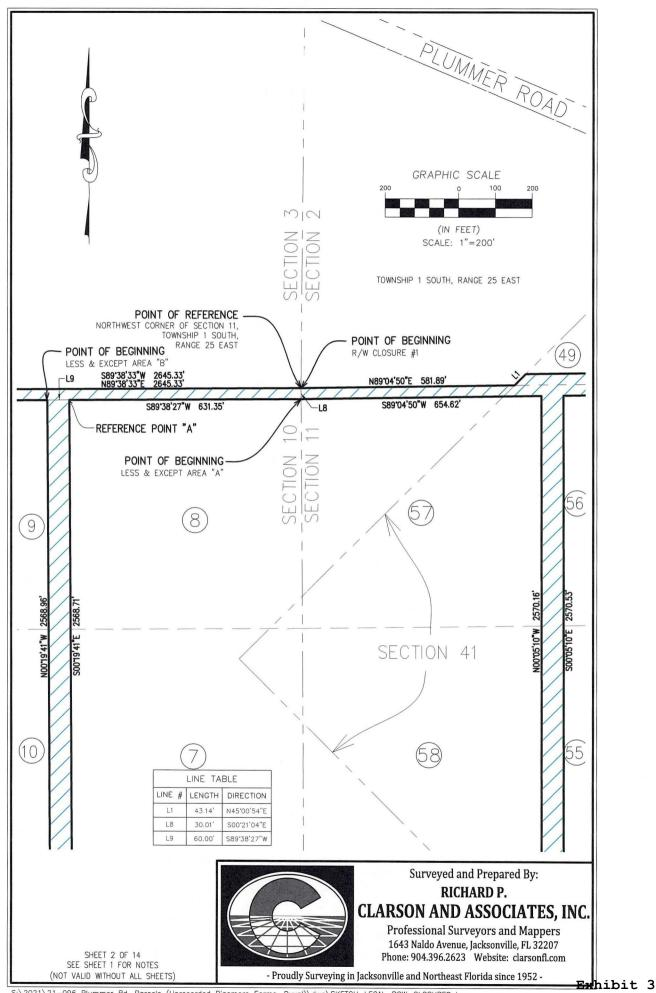
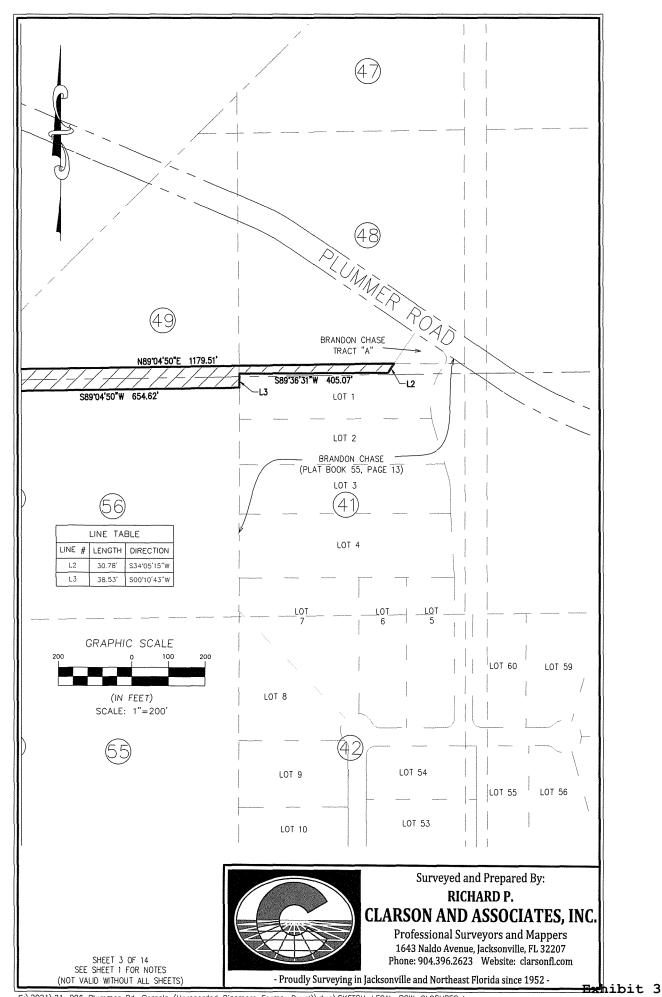
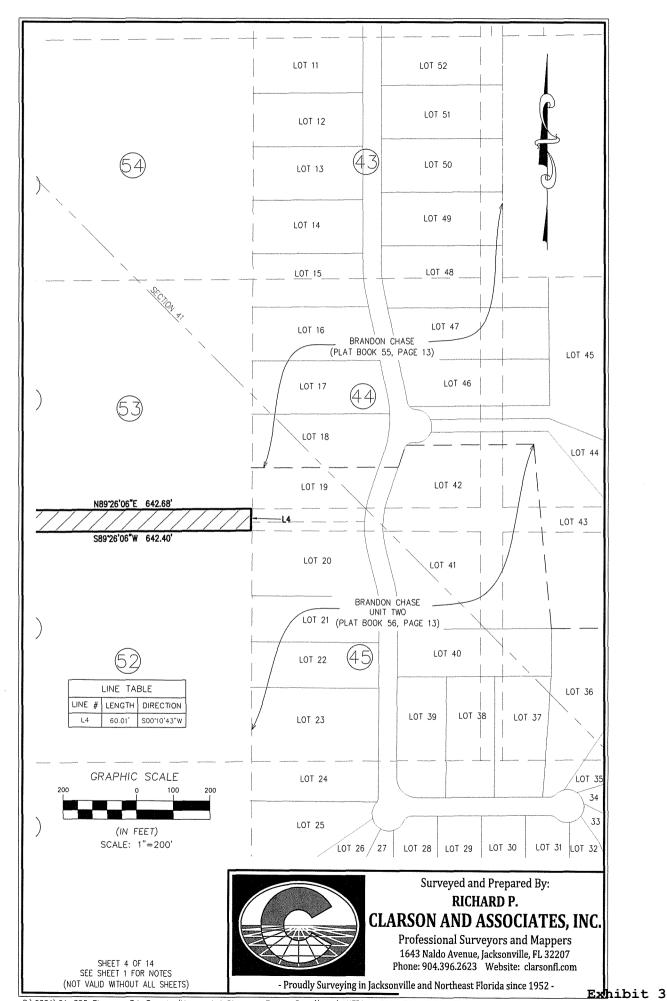
HOLD HARMLESS COVENANT

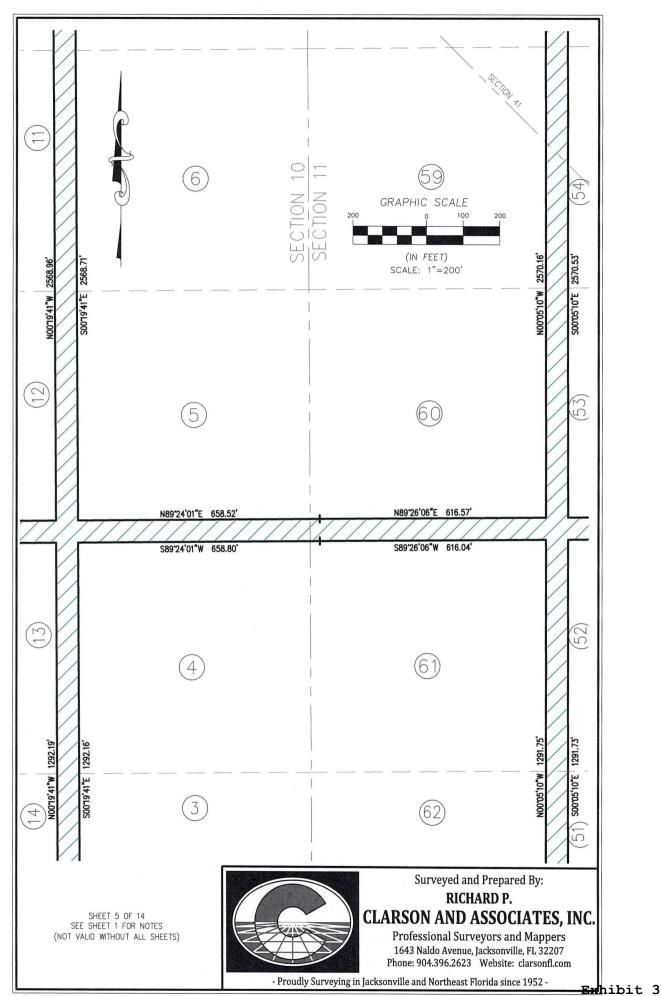
address is 1819 Goodwin St., Jacksonville, Florida	day of, 2023, by Plummer JV LLC, whose 32204 ("Grantor") in favor of the CITY OF JACKSONVILLE, a ation existing under the laws of the State of Florida, whose mailing address "City").
ORDINANCE, a copy of which is near RE#003839-0010 in Council District 8 and establish	adonment of City right-of-way or easement areas pursuant to CITY is attached hereto and incorporated by reference (the "Ordinance"), located hed in unrecorded Plat of Dinsmore Company's Official Map of Dinsmore rection of Robert M. Angas, Civil Engineer, all in Duval County, Florida.
officials, officers, employees, and agents against any clean kind or nature (including, but not by way of limitation corporeal) to persons, including death, or damage to propor easement areas, more particularly described in Extended i	demnifies, and will defend CITY OF JACKSONVILLE , its members, aim, action, loss, damage, injury, liability, cost and expense of whatever attorney fees and court costs) arising out of injury (whether mental or perty, arising out of or incidental to the use of the abandoned right-of-way chibit "A", attached hereto and incorporated herein by reference (the sor damages resulting from flooding or erosion. This Hold Harmless Exhibit "A". The adjacent property owner(s) who acquire the Property as intaining the Property.
or JEA of their reserved easement rights, if any, under the that such easement rights are reserved by City or JEA: (a landscaping is permissible but subject to removal or dar assigns, for any repairs to or replacement of the improvement and hold City and JEA harmless from, any and all loss, d (including death) or damage to property and improvement	cted by any permanent improvements that may impede the use by the City he provisions of the reserved easement and/or the Ordinance. In the event a) the construction of driveways and the installation of fences, hedges, and mage by the City or JEA at the expense of the Grantor, its successors and ments; and (b) Grantor, its successors and assigns, shall indemnify, defend, amage, action, claim, suit, judgment, cost, or expense for injury to persons ents (including destruction), in any manner resulting from or arising out of maintain, or removal of any improvements placed within the easement area EA's exercise of their rights in the reserved easement.
Signed and Sealed in Our Presence:	GRANTOR:
(Sign)	By:
	Name:
(Print)	Title:
(Sign)	
(Print)	
STATE OF FLORIDA COUNTY OF DUVAL The foregoing instrument was acknowledged before me by	y means of □ physical presence or □ online notarization, this day of
{NOTARY SEAL}	[Signature of Notary Public-State of Florida] [Name of Notary Typed, Printed, or Stamped]
Personally Known OR Produced Identification Type of Identification Produced	

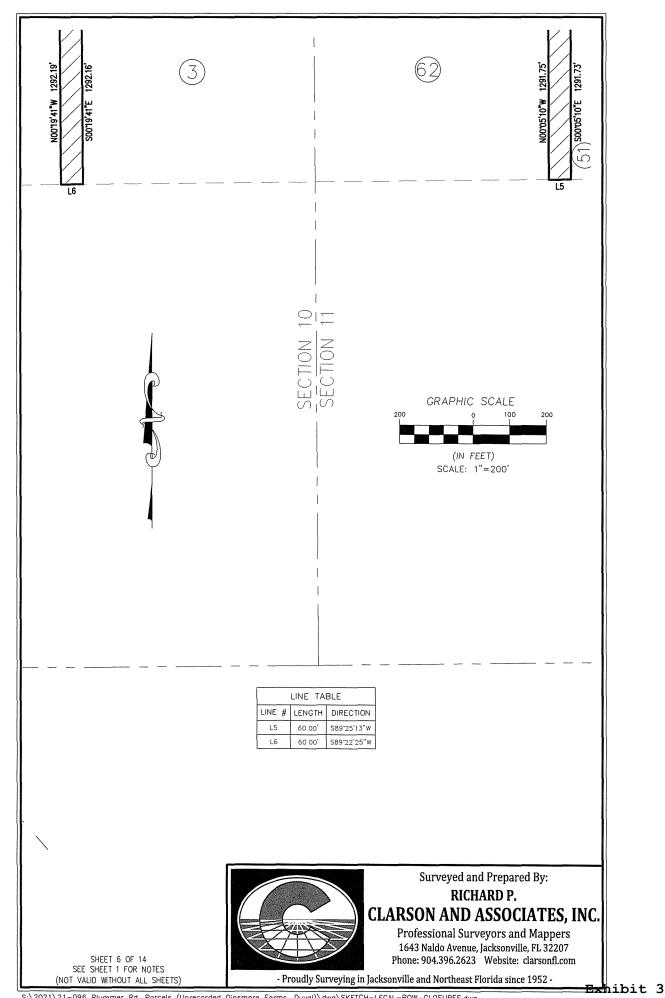


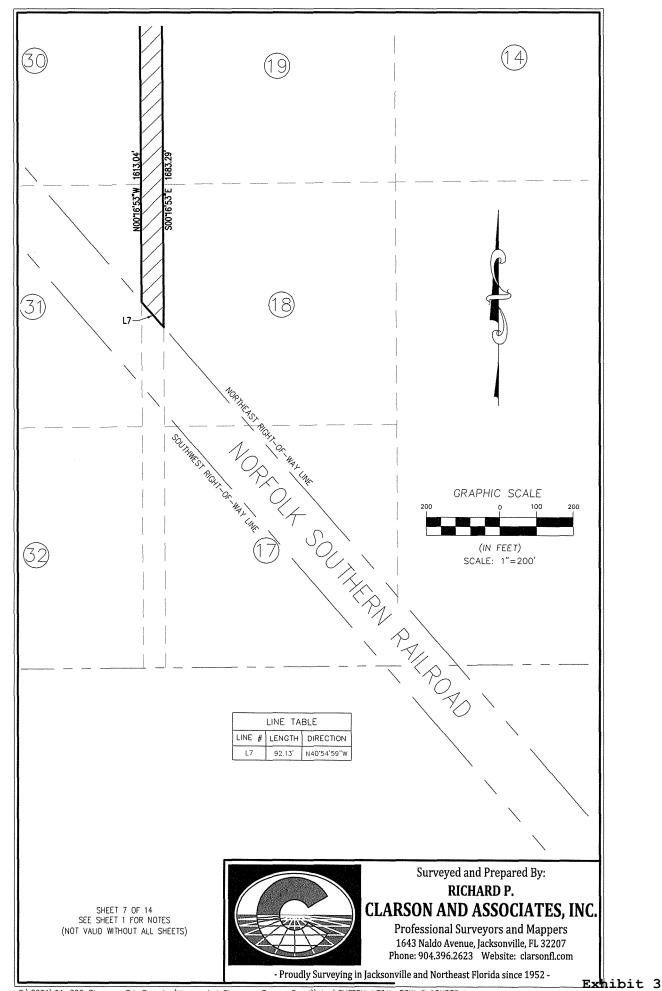


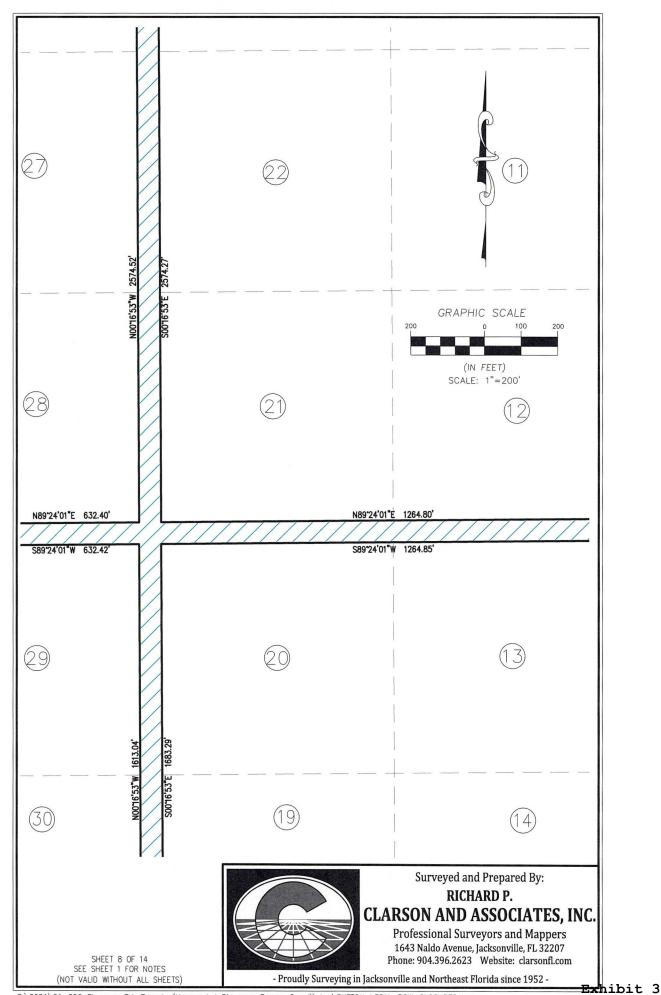


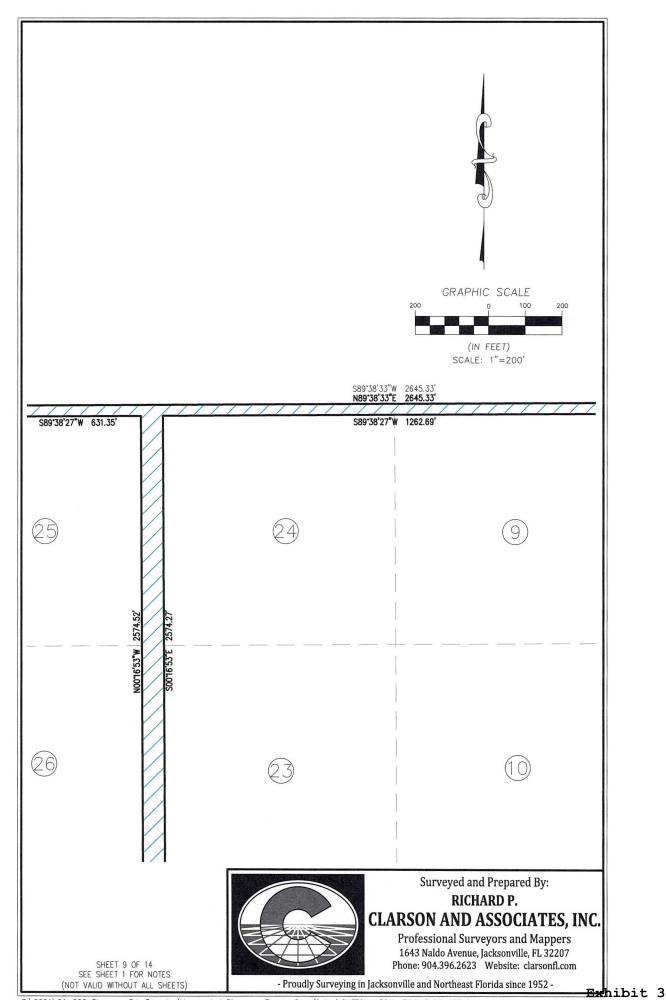


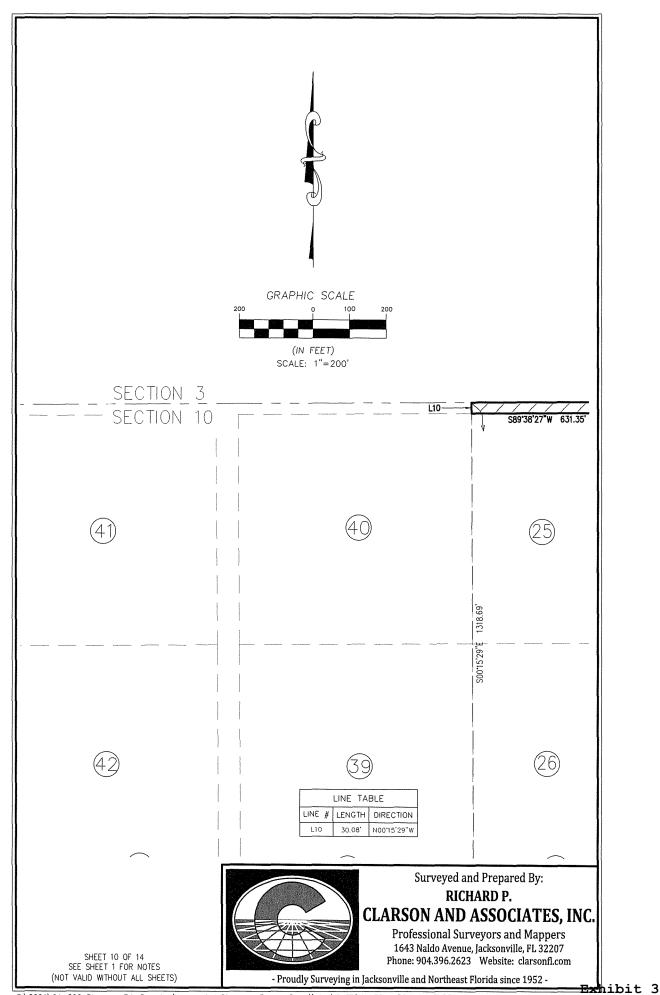


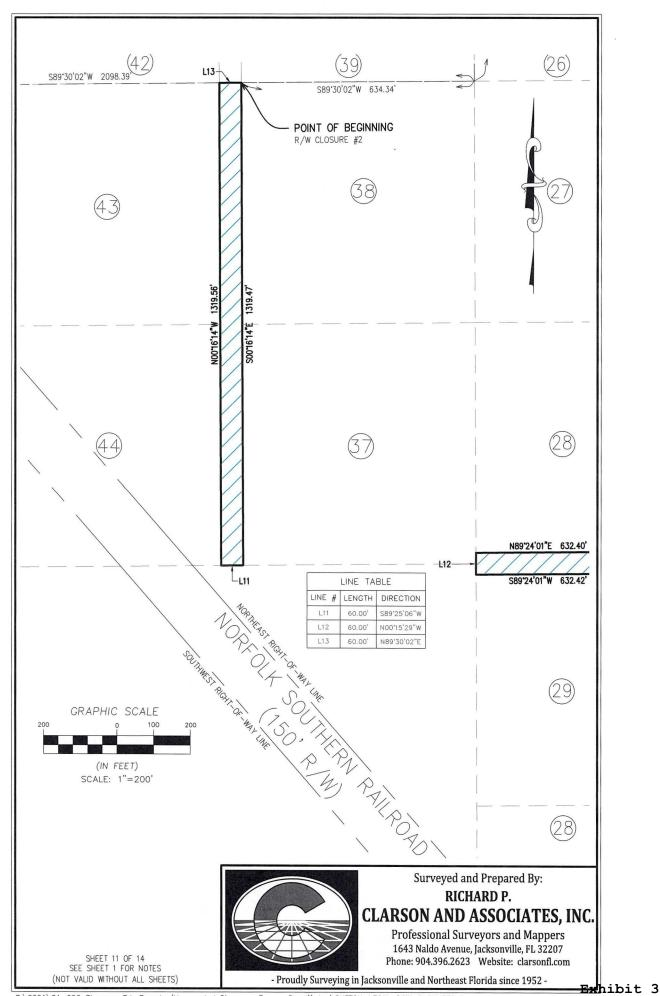


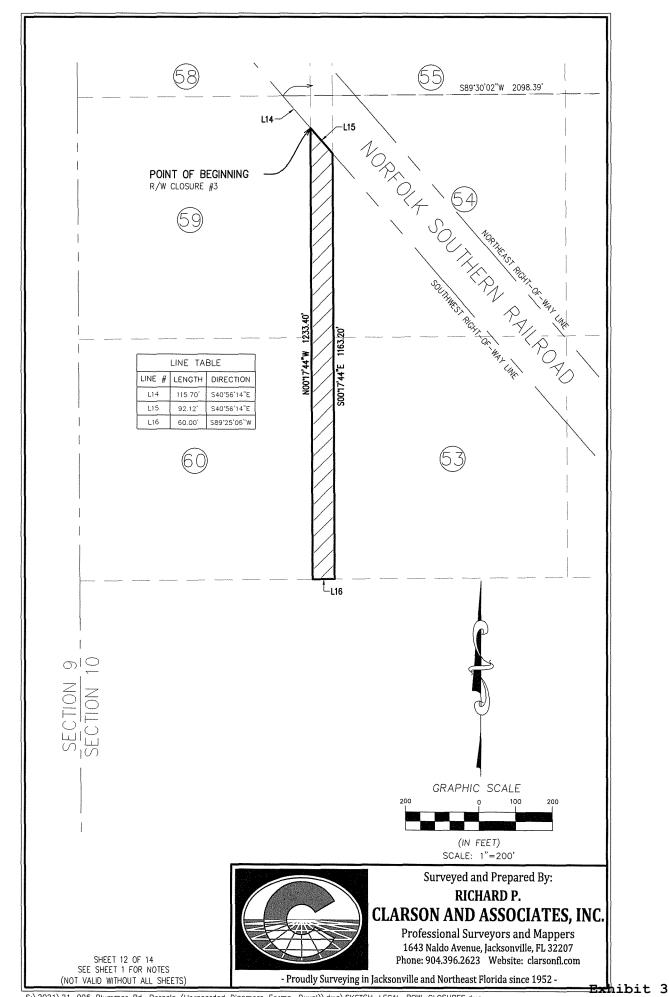












MAP SHOWING SKETCH & DESCRIPTION OF

RIGHT-OF-WAYS LYING IN SECTIONS 2, 10, 11 AND 41, TOWNSHIP 1 SOUTH, RANGE 25 EAST ACCORDING TO THE DINSMORE COMPANY'S OFFICIAL MAP OF DINSMORE AND DINSMORE FARMS, PREPARED AUGUST, 1933, UNDER DIRECTION OF ROBERT M. ANGAS, CIVIL ENGINEER, ALL IN DUVAL COUNTY, FLORIDA AND BEING MORE PARTICULARLY DESCRIBED AS FOLLOWS:

RIGHT-OF-WAY CLOSURE #

FOR A POINT OF BEGINNING, COMMENCE AT THE NORTHWEST CORNER OF SECTION 11, TOWNSHIP 1 SOUTH, RANGE 25 EAST OF SAID DUVAL COUNTY; THENCE EAST ALONG THE NORTH LINE OF SAID SECTION 11, NORTH 89' 04' 50" EAST, A DISTANCE OF 581.89 FEET, TO ITS INTERSECTION WITH THE NORTHWEST LINE EAST ALONG THE NORTH LINE OF SAID SECTION 11, NORTH 89' 04' 50' EAST, A DISTANCE OF 581.89 FEET, TO ITS INTERSECTION WITH THE NORTHWEST LINE OF SAID SECTION 41; THENCE NORTH 68' 02' 54" EAST, A DISTANCE OF 43.14 FEET TO THE SOUTHWEST CORNER OF FARM 49, SECTION 2 OF SAID DINSMORE FARMS, A DISTANCE OF 1,179.51 FEET TO THE NORTHWEST LINE OF TRACT "A", AS SHOWN ON THE PLAT OF BRANDON CHASE, AS RECORDED IN PLAT BOOK 55, PAGE 13 OF THE CURRENT PUBLIC RECORDS OF SAID COUNTY, THENCE SOUTHWESTELY ALONG NORTHWEST LINE OF SAID TRACT "A", SOUTH 34' 05' 15" WEST, A DISTANCE OF 1,179.51 FEET TO THE NORTHWEST LINE OF TRACT "A", AS SHOWN ON THE PLAT OF BRANDON CHASE, AS RECORDED IN PLAT BOOK 55, PAGE 13 OF THE CURRENT PUBLIC RECORDS OF SAID COUNTY, THENCE SOUTHWESTELY ALONG NORTHWEST LINE OF SAID TRACT "A", SOUTH 34' 05' 15" WEST, A DISTANCE OF 30.70 FEET TO THE NORTH LINE OF SAID TRACT "A", SOUTH 35' 05' 15" WEST, A DISTANCE OF 30.70 FEET TO THE NORTHWEST CORNER OF SAID LOT 1; THENCE ALONG THE WEST LINE OF SAID LOT 1, SOUTH 00' 10' 43" WEST, A DISTANCE OF 405.07 FEET TO THE NORTHEST CORNER OF SAID LOT 1; THENCE ALONG THE WEST LINE OF SAID LOT 1, SOUTH 00' 10' 43" WEST, A DISTANCE OF 654.62 FEET TO THE NORTHEST CORNER OF SAID FARM 56, SECTION 11; THENCE DEPARTING SAID NORTHWEST CORNER, SOUTH 00' 05' 10" EAST ALONG THE WESTELY LINES OF SAID FARM 56, SECTION 11, A DISTANCE OF 6,2570.53 FEET TO THE SOUTHWEST CORNER OF SAID FARM 53; THENCE DEPARTING SAID SOUTHWEST CORNER, SOUTH 00' 10' 43" WEST, A DISTANCE OF 664.64 FEET TO THE SOUTHWEST CORNER, NORTH 89' 26' 06" EAST, ALONG THE SOUTH LINE OF SAID FARM 53, A DISTANCE OF 6.54.68 FEET TO THE SOUTHWEST CORNER, NORTH 09' 26' 10' EAST, ALONG THE SOUTH SOUTH CORNER, SOUTH 00' 10' 43' WEST, A DISTANCE OF 6.54.40 FEET TO THE NORTHWEST CORNER OF SAID FARM 52; THENCE DEPARTING SAID SOUTHWEST CORNER, SOUTH 00' 10' 43' WEST, A DISTANCE OF 6.54.40 FEET TO THE NORTHWEST CORNER OF SAID FARM 52; THENCE DEPARTING SAID NORTHWEST CORNER, SOUTH 00' 05' 10' EAST, ALONG THE WEST LINES OF SAID FARM 52, WEST, A DISTANCE OF 60.00 FEET TO THE SOUTHEAST CORNER OF SAID FARM 62, SECTION 11; THENCE DEPARTING SAID SOUTHEAST CORNER, NORTH 00 05' 10" WEST, ALONG THE EAST LINE OF SAID FARM 62, AND FARM 61, SECTION 11, A DISTANCE OF 1,291.75 FEET TO THE NORTHEAST CORNER OF SAID FARM 61; THENCE DEPARTING SAID NORTHEAST CORNER, SOUTH 89' 26' 06" WEST, ALONG THE NORTH LINE OF SAID FARM 61, A DISTANCE OF 616.04 FEET; THENCE CONTINUE ALONG THE NORTH LINE OF SAID FARM 61 AND THE NORTH LINE OF FARM 4, SECTION 10, SOUTH 89' 24' 01" WEST, A DISTANCE OF 658.80 FEET TO THE NORTH-WEST CORNER OF SAID FARM 4; THENCE DEPARTING SAID NORTH-WEST CORNER, SOUTH 00' 19' 41" EAST, ALONG THE WEST LINE OF FARM 4 AND FARM 3, SECTION 10, A DISTANCE OF 1,292.16 FEET TO THE SOUTH-WEST CORNER OF SAID FARM 3; THENCE DEPARTING SAID SOUTH-WEST CORNER, SOUTH 89' 22' 25" WEST, A DISTANCE OF 60.00 FEET TO THE SOUTHEAST CORNER OF FARM 14, SECTION 10; THENCE DEPARTING SAID SOUTHEAST CORNER, NORTH 00' 19' 41" WEST, ALONG THE EAST LINE OF SAID FARM 14 AND FARM 13, SECTION 10, A DISTANCE OF 1,292.19 FEET TO THE NORTHEAST CORNER OF SAID FARM 13, THENCE DEPARTING SAID NORTHEAST CORNER, SOUTH 89' 24' 01" WEST, ALONG THE NORTH LINE OF SAID FARM 13 AND FARM 20, CORNER OF SAID FARM 13, THENCE DEPARTING SAID NORTHEAST CORNER, SOUTH 89' 24' 01" WEST, ALONG THE NORTH LINE OF SAID FARM 13 AND FARM 20, SECTION 10, A DISTANCE OF 1,264.85 FEET TO THE NORTHWEST CORNER, SOUTH 00' 16' 53" EAST, ALONG THE WEST LINE OF SAID FARM 20 AND FARMS 19 AND 18, SECTION 10, A DISTANCE OF 1,683.29 FEET TO A POINT ON THE NORTHEAST RIGHT—OF—WAY LINE OF NORTOLK SOUTHERN RAILROAD; THENCE ALONG THE NORTHEAST RIGHT—OF—WAY LINE OF SAID NORFOLK SOUTHERN RAILROAD, NORTH 40' 54' 59" WEST, A DISTANCE OF 92.13 FEET TO ITS INTERSECTION WITH THE EAST LINE OF FARM 31, SECTION 10; THENCE DEPARTING NORTHEAST RIGHT—OF—WAY LINE OF SAID FARM 31 AND FARMS 30 AND 29, SECTION 10; A DISTANCE OF 1,613.04 FEET TO THE NORTHEAST CORNER OF SAID FARM 29; THENCE DEPARTING SAID NORTHEAST CORNER, SOUTH 89' 24' 01" WEST, ALONG THE NORTH LINE OF SAID FARM 31 AND FARMS 30 AND 29, SECTION 10; A DISTANCE OF 1,613.04 FEET TO THE NORTHEAST CORNER OF SAID FARM 29; THENCE DEPARTING SAID NORTHEAST CORNER, SOUTH 89' 24' 01" WEST, ALONG THE NORTH LINE OF SAID FARM 29, A DISTANCE OF 632.42 FEET TO THE NORTHWEST CORNER OF SAID FARM 29; THENCE DEPARTING SAID WEST, ALONG THE NORTH LINE OF SAID FARM 29, A DISTANCE OF 632.42 FEET TO THE NORTHWEST CORNER OF SAID FARM 29; THENCE DEPARTING SAID NORTHWEST CORNER OF NORTH 00: 15' 29" WEST, A DISTANCE OF 63.00 FEET TO THE SOUTHWEST CORNER OF FARM 28, SECTION 10; THENCE DEPARTING SAID SOUTHWEST CORNER, NORTH 89' 24' 01" EAST, ALONG THE SOUTH LINE OF SAID FARM 28, A DISTANCE OF 632.40 FEET TO THE SOUTHEAST CORNER OF SAID FARM 28, THENCE DEPARTING SAID SOUTHEAST CORNER, NORTH 00' 16' 53" WEST, ALONG THE EAST LINE OF SAID FARM 28 AND FARMS 27, 26, AND 25, SECTION 10, A DISTANCE OF 2,574.52 FEET TO THE NORTHEAST CORNER OF SAID FARM 25; THENCE DEPARTING SAID NORTHEAST CORNER, SOUTH 89' 38' 27" WEST, ALONG THE NORTH LINE OF SAID FARM 25, THENCE DEPARTING SAID NORTHWEST CORNER, NORTH 00' 15' 29" WEST, A DISTANCE OF 30.08 FEET TO THE THE NORTH LINE OF SAID SECTION 10; THENCE NORTH 89' 38' 33" EAST, ALONG THE NORTH LINE OF SAID SCTION 10, A DISTANCE OF 30.08 FEET TO THE THE NORTH LINE OF SAID SECTION 10; THENCE NORTH 89' 38' 33" EAST, ALONG THE NORTH LINE OF SAID SCTION 10, A DISTANCE OF 30.08 FEET TO THE PIEND OF SAID SECTION 10; THENCE NORTH 89' 38' 33" EAST, ALONG THE NORTH LINE OF SAID SCTION 10, A DISTANCE OF 30.08 FEET TO THE PIEND OF BEGINNING. ALONG THE NORTH LINE OF SAID SECTION 10, A DISTANCE OF 2,645.33 FEET TO THE POINT OF BEGINNING.

LESS & EXCEPT AREA "A"

FARMS 5, 6, 7 AND 8, SECTION 10 AND FARMS 57, 58, 59 AND 60, SECTION 11 ACCORDING TO THE DINSMORE COMPANY'S OFFICIAL MAP OF DINSMORE AND DINSMORE FARMS, PREPARED AUGUST, 1933, UNDER DIRECTION OF ROBERT M. ANGAS, CIVIL ENGINEER, ALL IN DUVAL COUNTY, FLORIDA AND BEING MORE PARTICULARLY DESCRIBED AS FOLLOWS:
FOR A POINT OF REFERENCE, COMMENCE AT THE NORTHWEST CORNER OF SECTION 11, TOWNSHIP 1 SOUTH, RANGE 25 EAST OF SAID DUVAL COUNTY; THENCE ALONG THE WEST LINE OF SAID SECTION 11, SOUTH 00' 21' 04" EAST, A DISTANCE OF 30.01 FEET TO THE NORTHEAST CORNER OF FARM 8, SECTION 10, AND THE POINT OF BEGINNING; THENCE DEPARTING SAID NORTHEAST CORNER, SOUTH 89' 38' 27" WEST, A DISTANCE OF 631.35 FEET TO THE NORTHWEST CORNER IHE POINT OF BEGINNING; THENCE DEPARTING SAID NORTHEAST CORNER, SOUTH 89' 38' 27" WEST, A DISTANCE OF 631.35 FEET TO THE NORTHWEST CORNER OF SAID FARM 8, ALSO KNOWN AS REFERENCE POINT "A"; THENCE DEPARTING SAID NORTHWEST CORNER, SOUTH 00' 19' 41" EAST, ALONG THE WEST LINES OF SAID FARM 8 AND 7, 6, AND 5, SECTION 10, A DISTANCE OF 2,588.71 FEET TO THE SOUTHWEST CORNER OF SAID FARM 5. THENCE DEPARTING SAID SOUTHWEST CORNER, NORTH 89' 24' 01" EAST, ALONG THE SOUTH LINES OF SAID FARM 5 AND FARM 60, SECTION 10, A DISTANCE OF 658.52 FEET; THENCE NORTH 89' 26' 06" EAST, A DISTANCE OF 616.57 FEET TO THE SOUTHEAST CORNER OF SAID FARM 60, SECTION 11; THENCE DEPARTING SAID SOUTHEAST CORNER, NORTH 00' 05' 10" WEST, ALONG THE EAST LINE OF SAID FARM 60 AND FARMS 59, 58, AND 57, SECTION 11, A DISTANCE OF 2570.16 FEET TO THE NORTHEAST CORNER OF SAID FARM 57, A DISTANCE OF 654.62 FEET TO THE POINT OF BEGINNING.

FARMS 9, 10, 11, 12, 21, 22, 23 AND 24, SECTION 10 ACCORDING TO THE DINSMORE COMPANY'S OFFICIAL MAP OF DINSMORE AND DINSMORE FARMS, PREPARED AUGUST, 1933, UNDER DIRECTION OF ROBERT M. ANGAS, CIVIL ENGINEER, ALL IN DUVAL COUNTY, FLORIDA AND BEING MORE PARTICULARLY DESCRIBED AS

FOR A POINT OF REFERENCE, COMMENCE AT THE AFOREMENTIONED REFERENCE POINT "A"; THENCE DEPARTING SAID REFERENCE POINT "A", SOUTH 89' 38' 27" WEST, A DISTANCE OF 60.00 FEET TO THE NORTHEAST CORNER OF FARM 9, SECTION 10 AND THE POINT OF BEGINNING; THENCE DEPARTING SAID NORTHEAST CORNER, SOUTH 89' 38' 27" WEST, ALONG THE NORTH LINES OF SAID FARM 9 AND FARM 24, SECTION 10, A DISTANCE OF 1,282.69 FEET TO THE NORTHWEST CORNER, SOUTH 00' 16' 53" EAST, ALONG THE WEST LINES OF SAID FARM 24 AND FARMS 23, 22, AND 21, SECTION 10, A DISTANCE OF 2,574.27 FEET TO THE SOUTHWEST CORNER OF SAID FARM 21; THENCE DEPARTING SAID SOUTHWEST CORNER, NORTH 89' 24' 01" EAST, ALONG THE SOUTH LINES OF SAID FARM 21 AND FARM 12, SECTION 10, A DISTANCE OF 1,264.80 FEET TO THE SOUTHEAST CORNER OF SAID FARM 12; THENCE DEPARTING SAID SOUTHEAST CORNER, NORTH 00' 19' 41" EAST, ALONG THE EAST LINES OF SAID FARM 12 AND FARMS 11, 10, AND 9, SECTION 10, A DISTANCE OF 2,568.96 FEET TO THE NORTHEAST CORNER OF SAID FARM 9 AND THE POINT OF BEGINNING.

PPROVED ESCRIPTION AGREES WITH MAP ENGINEERS OFFICE PO/SURVEY BRANCH Date 7 By

> SHEET 13 OF 14 SEE SHEET 1 FOR NOTES (NOT VALID WITHOUT ALL SHEETS"



Surveyed and Prepared By:

RICHARD P. CLARSON AND ASSOCIATES, INC.

Professional Surveyors and Mappers 1643 Naldo Avenue, Jacksonville, FL 32207 Phone: 904.396.2623 Website: clarsonfl.com

- Proudly Surveying in Jacksonville and Northeast Florida since 1952 -

Exhibit 3

MAP SHOWING SKETCH & DESCRIPTION OF

TOGETHER WITH

RIGHT-OF-WAY LYING IN SECTION 10, TOWNSHIP 1 SOUTH, RANGE 25 EAST ACCORDING TO THE DINSMORE COMPANY'S OFFICIAL MAP OF DINSMORE AND DINSMORE FARMS, PREPARED AUGUST, 1933, UNDER DIRECTION OF ROBERT M. ANGAS, CIVIL ENGINEER, ALL IN DUVAL COUNTY, FLORIDA AND BEING MORE PARTICULARLY DESCRIBED AS FOLLOWS:

RIGHT-OF-WAY CLOSURE #2

FOR A POINT OF REFERENCE, COMMENCE AT THE NORTHWEST CORNER OF SECTION 11, TOWNSHIP 1 SOUTH, RANGE 25 EAST OF SAID DUVAL COUNTY; THENCE WEST ALONG THE NORTH LINE OF SECTION 10, SOUTH 89' 38' 33" WEST, A DISTANCE OF 2,645.33 FEET; THENCE DEPARTING THE NORTH LINE OF SAID SECTION 10, SOUTH 00' 15' 29" EAST, ALONG THE NORTH LINE OF SAID FARMS 25 AND 26, SECTION 10, A DISTANCE OF 1,318.69 FEET, TO THE SOUTHWEST CORNER OF SAID FARM 26; THENCE DEPARTING SAID SOUTHWEST CORNER, SOUTH 89' 30' 20" WEST, ALONG THE NORTH LINE OF SAID FARM 38, SECTION 10, A DISTANCE OF 634.34 FEET TO THE NORTHWEST CORNER OF FARM 38 AND THE POINT OF BEGINNING; THENCE DEPARTING SAID NORTHWEST CORNER, SOUTH 00' 16' 14" EAST, ALONG THE WEST LINES OF SAID FARM 38 AND FARM 37, SECTION 10, A DISTANCE OF 1,319.47 FEET TO THE SOUTHWEST CORNER OF SAID FARM 37; THENCE DEPARTING SAID SOUTHWEST CORNER SOUTH 89' 30' 05' WEST, A DISTANCE OF 60.00 FEET TO THE SOUTHEAST CORNER OF FARM 44, SECTION 10, THENCE NORTH 00' 16' 14" WEST, ALONG THE EAST LINE OF SAID FARM 44 AND FARM 43, SECTION 10, A DISTANCE OF 1,319.56 FEET, TO THE NORTHEAST CORNER OF SAID FARM 43; THENCE DEPARTING SAID NORTHEAST CORNER, NORTH 89' 30' 02" EAST, A DISTANCE OF 1,319.56 FEET, TO THE NORTHEAST CORNER OF SAID FARM 43; THENCE DEPARTING SAID NORTHEAST CORNER, NORTH 89' 30' 02" EAST, A DISTANCE OF 60.00 FEET, TO THE POINT OF BEGINNING.

TOGETHER WITH

RIGHT-OF-WAY LYING IN SECTION 10, TOWNSHIP 1 SOUTH, RANGE 25 EAST ACCORDING TO THE DINSMORE COMPANY'S OFFICIAL MAP OF DINSMORE AND DINSMORE FARMS, PREPARED AUGUST, 1933, UNDER DIRECTION OF ROBERT M. ANGAS, CIVIL ENGINEER, ALL IN DUVAL COUNTY, FLORIDA AND BEING MORE PARTICULARLY DESCRIBED AS FOLLOWS:

RIGHT-OF-WAY CLOSURE #3

FOR A POINT OF REFERENCE, COMMENCE AT THE NORTHWEST CORNER OF SECTION 11, TOWNSHIP 1 SOUTH, RANGE 25 EAST OF SAID DUVAL COUNTY; THENCE WEST ALONG THE NORTH LINE OF SAID SECTION 11 SOUTH 89 38' 38" WEST, A DISTANCE OF 2,645.33 FEET; THENCE DEPARTING THE NORTH LINE OF SAID SECTION 10, SOUTH 00' 15' 29" EAST, ALONG THE WEST LINE OF FARM 26 AND FARM 26, SECTION 10, A DISTANCE OF 1,318.69 FEET, TO THE SOUTHWEST CORNER OF SAID FARM 26; THENCE DEPARTING SAID SOUTHWEST CORNER, SOUTH 89' 30' 02" WEST, A DISTANCE OF 1,098.39 FEET TO A POINT ON THE SOUTHWEST RIGHT-OF-WAY LINE, SOUTH 40' 56' 14" EAST, A DISTANCE OF 115.70 FEET TO THE POINT OF BEGINNING; THENCE CONTINUING ALONG SAID SOUTHWEST RIGHT-OF-WAY LINE, SOUTH 40' 56' 14" EAST, A DISTANCE OF 115.70 FEET TO THE POINT OF BEGINNING; THENCE CONTINUING ALONG SAID SOUTHWEST RIGHT-OF-WAY LINE, SOUTH 40' 56' 14" EAST, A DISTANCE OF 92.12 FEET TO THE POINT OF BEGINNING; THENCE OF FARM 54, SECTION 10; THENCE SOUTH 00' 17' 44" EAST, ALONG THE WEST LINES OF FARM 54 AND FARM 53, A DISTANCE OF 1,163.20 FEET TO THE SOUTHWEST CORNER OF SAID FARM 53; THENCE DEPARTING SAID SOUTHWEST CORNER SOUTH 89' 25' 06" WEST, A DISTANCE OF 60.00 FEET TO THE SOUTHEST CORNER OF FARM 60, SECTION 10; THENCE NORTH 00' 17' 44" WEST, ALONG THE EAST LINES OF SAID FARM 60 AND FARM 59, SECTION 10, A DISTANCE OF 1,233.40 FEET, TO THE POINT OF BEGINNING.





Surveyed and Prepared By:

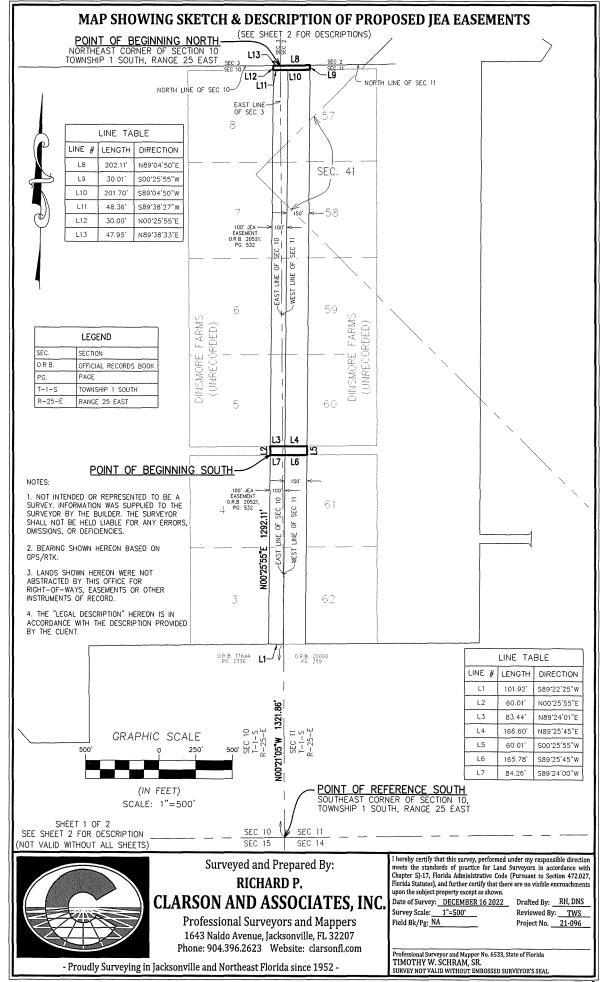
RICHARD P. CLARSON AND ASSOCIATES, INC.

Professional Surveyors and Mappers 1643 Naldo Avenue, Jacksonville, FL 32207 Phone: 904.396.2623 Website: clarsonfl.com

- Proudly Surveying in Jacksonville and Northeast Florida since 1952 -

SHEET 14 OF 14

SEE SHEET 1 FOR NOTES
(NOT VALID WITHOUT ALL SHEETS)



MAP SHOWING SKETCH & DESCRIPTION OF PROPOSED JEA EASEMENTS

SHEET 2 OF 2 SEE SHEET 1 FOR SKETCHES (NOT VALID WITHOUT ALL SHEETS)

ROW THROUGH SOUTH:

A PORTION OF AN UNRECORDED ROAD RIGHT-OF-WAY LOCATED IN SECTIONS 10 & 11, TOWNSHIP 1 SOUTH, RANGE 25 EAST, ACCORDING TO THE DINSMORE COMPANY'S OFFICIAL MAP OF DINSMORE AND DINSMORE FARMS (UNRECORDED), PREPARED AUGUST 1933 UNDER DIRECTION OF ROBERT M. ANGUS, CIVIL ENGINEER, ALL IN DUVAL COUNTY, FLORIDA.

FOR A POINT OF REFERENCE, COMMENCE AT THE SOUTHEAST CORNER OF SECTION 10, TOWNSHIP 1 SOUTH, RANGE 25 EAST OF SAID DUVAL COUNTY; THENCE NORTH 00° 21' 05" WEST ALONG THE EAST LINE OF SAID SECTION 10, A DISTANCE OF 1,321.86 FEET TO THE NORTHEAST CORNER OF LANDS DESCRIBED IN OFFICIAL RECORDS BOOK 17694, PAGE 2336 OF THE CURRENT PUBLIC RECORDS OF SAID COUNTY; THENCE DEPARTING EAST LINE OF SAID SECTION 10 SOUTH 89' 22' 25" WEST, ALONG THE NORTH LINE OF SAID OFFICIAL RECORDS BOOK 17694, PAGE 2336, A DISTANCE OF 101.92 FEET; THENCE NORTH 00° 25' 55" EAST, A DISTANCE OF 1,292.11 FEET TO THE POINT OF BEGINNING; THENCE NORTH 00° 25' 55" EAST, A DISTANCE OF 60.01 FEET; THENCE NORTH 89' 24' 01" EAST, A DISTANCE OF 83.44 FEET TO A POINT ON THE EAST LINE OF SAID SECTION 10; THENCE NORTH 89' 25' 45" EAST, A DISTANCE OF 166.60 FEET; THENCE SOUTH 00° 25' 55" WEST, A DISTANCE OF 60.01 FEET; THENCE SOUTH 89' 25' 45" WEST, A DISTANCE OF 165.78 FEET TO A POINT ON THE EAST LINE OF SAID SECTION 10; THENCE SOUTH 89' 25' 45" WEST, A DISTANCE OF 84.26 FEET TO THE POINT OF BEGINNING.

LAND THUS DESCRIBED CONTAINS 0.34 ACRES, MORE OR LESS.

ROW THROUGH NORTH:

A PORTION OF AN UNRECORDED ROAD RIGHT-OF-WAY LOCATED IN SECTIONS 10 AND 11, TOWNSHIP 1 SOUTH, RANGE 25 EAST, ACCORDING TO THE DINSMORE COMPANY'S OFFICIAL MAP OF DINSMORE AND DINSMORE FARMS (UNRECORDED), PREPARED AUGUST 1933 UNDER DIRECTION OF ROBERT M. ANGUS, CIVIL ENGINEER, ALL IN DUVAL COUNTY, FLORIDA.

FOR A POINT OF BEGINNING, COMMENCE AT THE NORTHEAST CORNER OF SAID SECTION 10; THENCE NORTH 89° 04′ 50″ EAST ALONG THE NORTH LINE OF SAID SECTION 11, A DISTANCE OF 202.11 FEET; THENCE DEPARTING SAID NORTH LINE SOUTH 00° 25′ 55″ WEST, A DISTANCE OF 30.01 FEET; THENCE SOUTH 89° 04′ 50″ WEST, A DISTANCE OF 201.70 FEET TO A POINT ON THE EAST LINE OF SAID SECTION 10; THENCE SOUTH 89° 38′ 27″ WEST, A DISTANCE OF 48.36 FEET; THENCE NORTH 00° 25′ 55″ EAST, A DISTANCE OF 30.00 FEET TO A POINT ON THE NORTH LINE OF SAID SECTION 10; THENCE NORTH 89° 38′ 33″ EAST ALONG SAID NORTH LINE OF SAID SECTION 10, A DISTANCE OF 47.95 FEET TO THE NORTHEAST CORNER OF SAID SECTION 10 AND THE POINT OF BEGINNING.

AND THUS DESCRIBED CONTAINS 0.17 ACRES, MORE OR LESS.





Surveyed and Prepared By:

RICHARD P. CLARSON AND ASSOCIATES, INC.

Professional Surveyors and Mappers 1643 Naldo Avenue, Jacksonville, FL 32207 Phone: 904.396.2623 Website: clarsonfl.com

- Proudly Surveying in Jacksonville and Northeast Florida since 1952 -