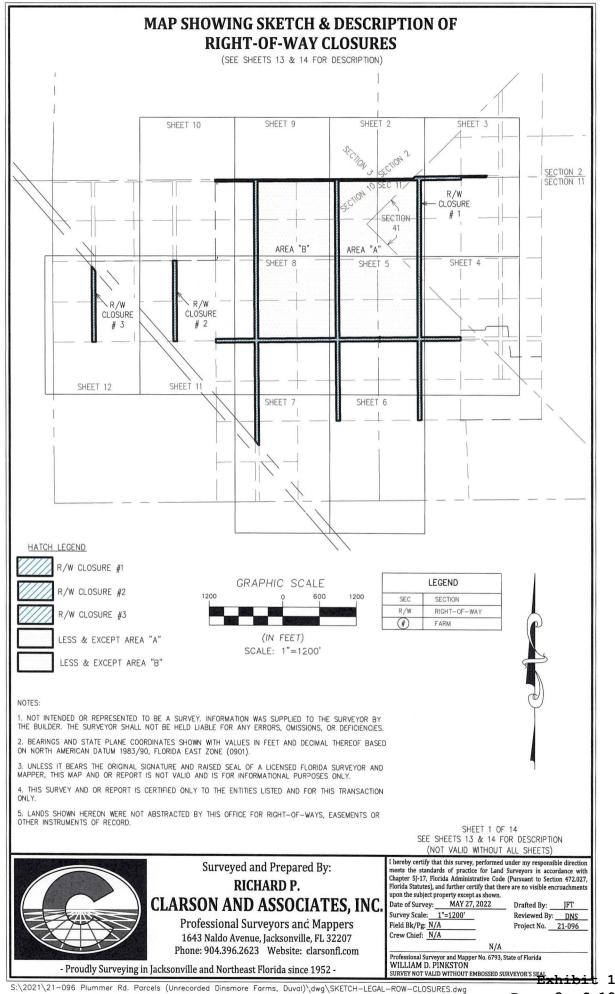
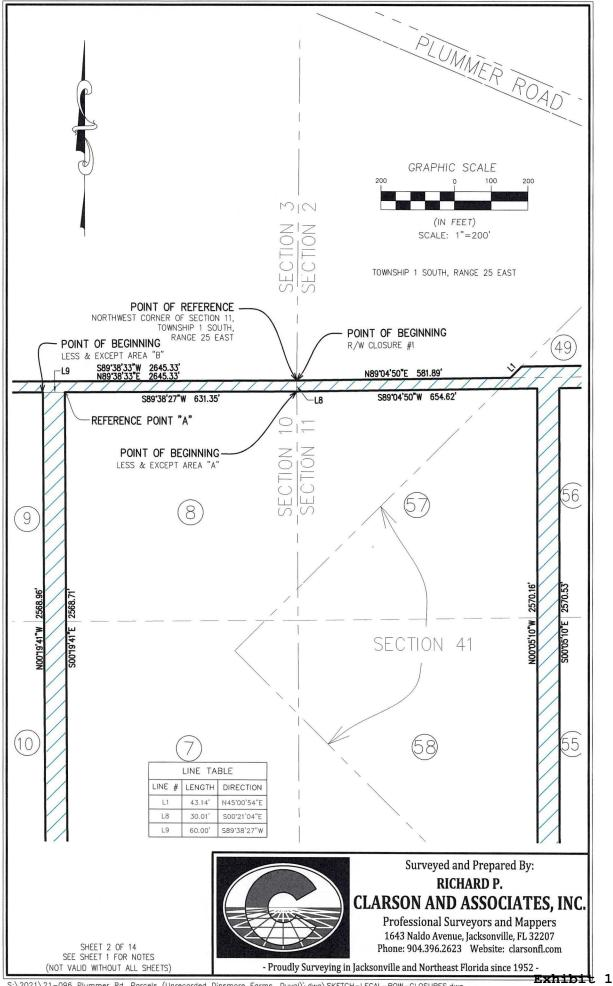




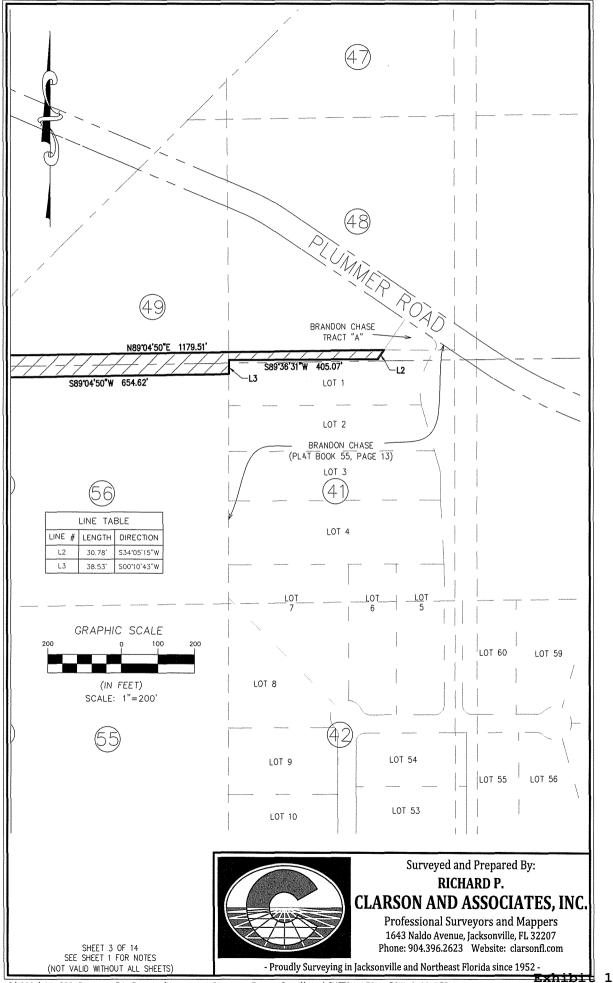
Exhibit 1 Page 2 of 18



Page 3 of 18

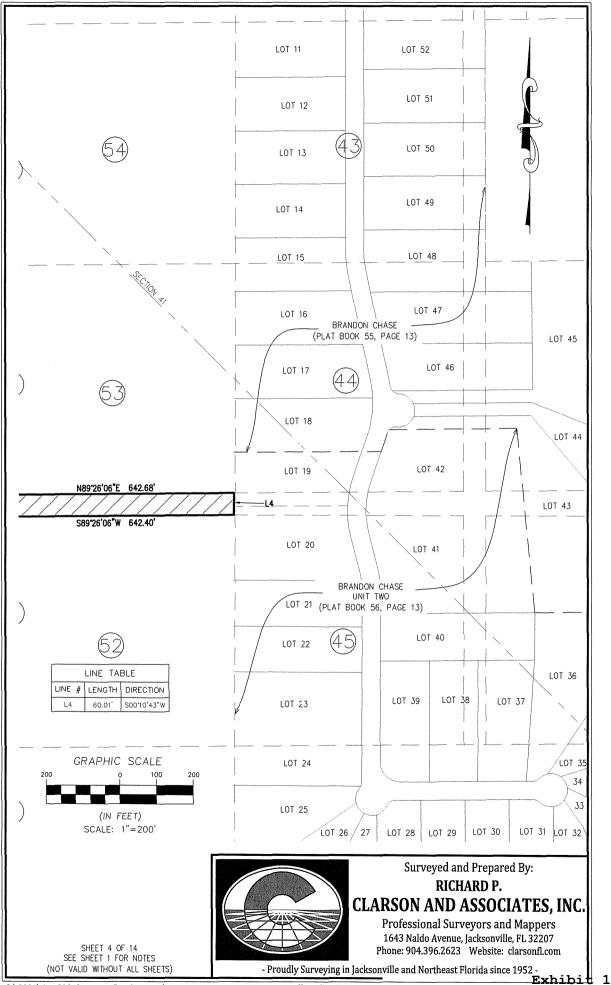


Page 4 of 18

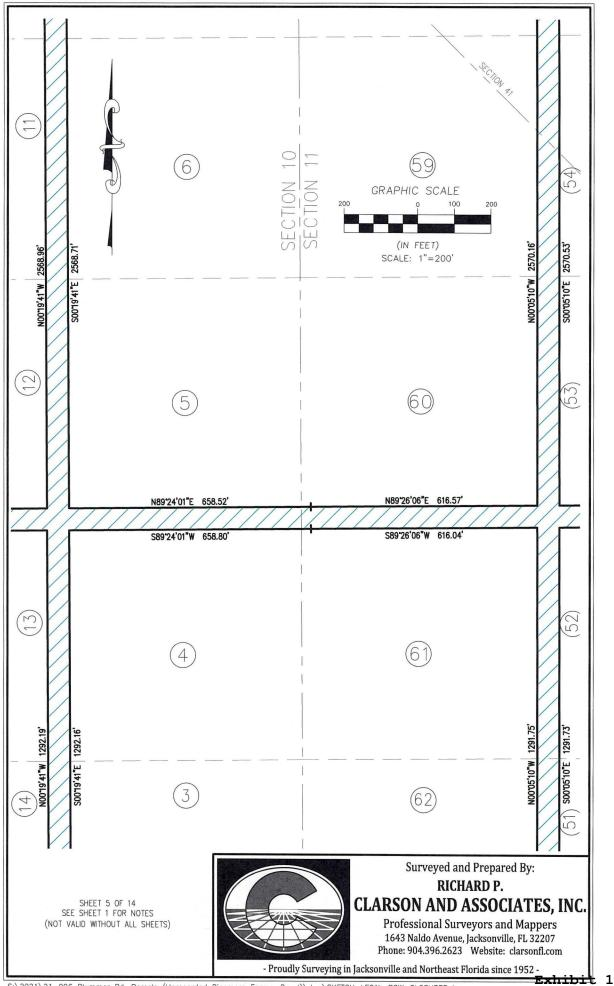


S:\2021\21-096 Plummer Rd. Parcels (Unrecorded Dinsmore Farms, Duval)\dwg\SKETCH-LEGAL-ROW-CLOSURES.dwg

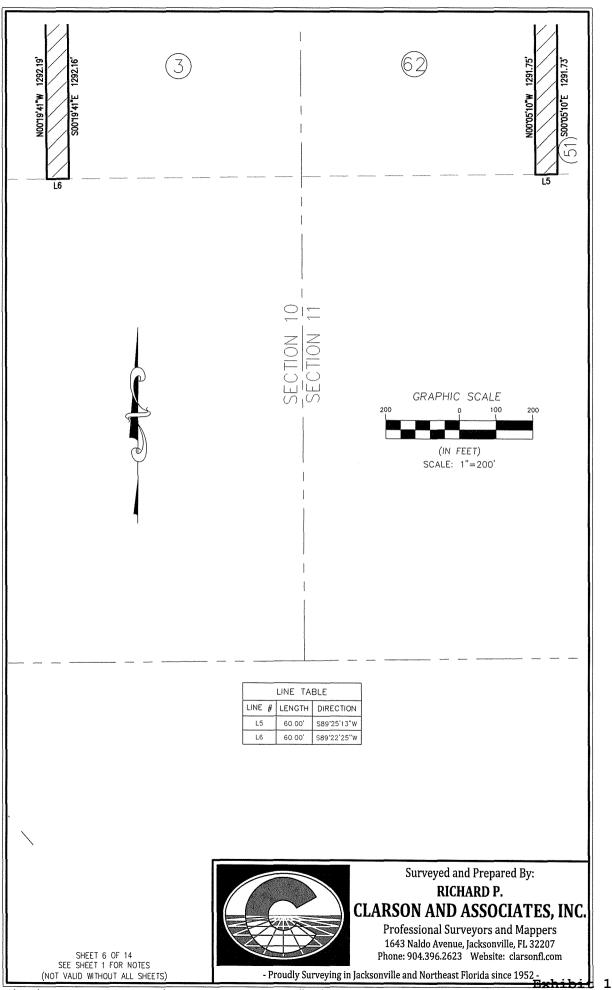
Page 5 of 18



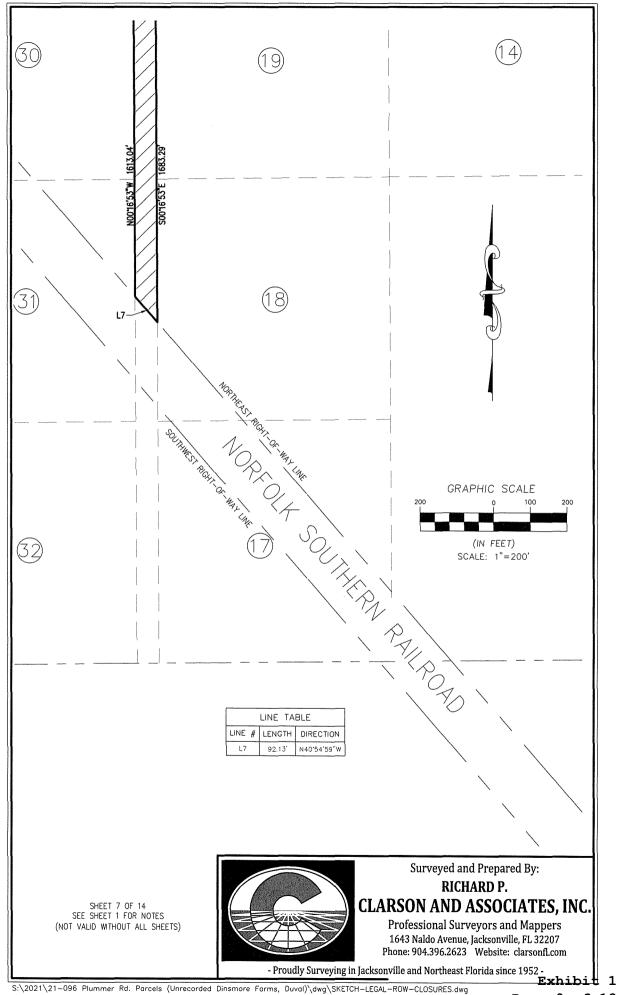
Page 6 of 18



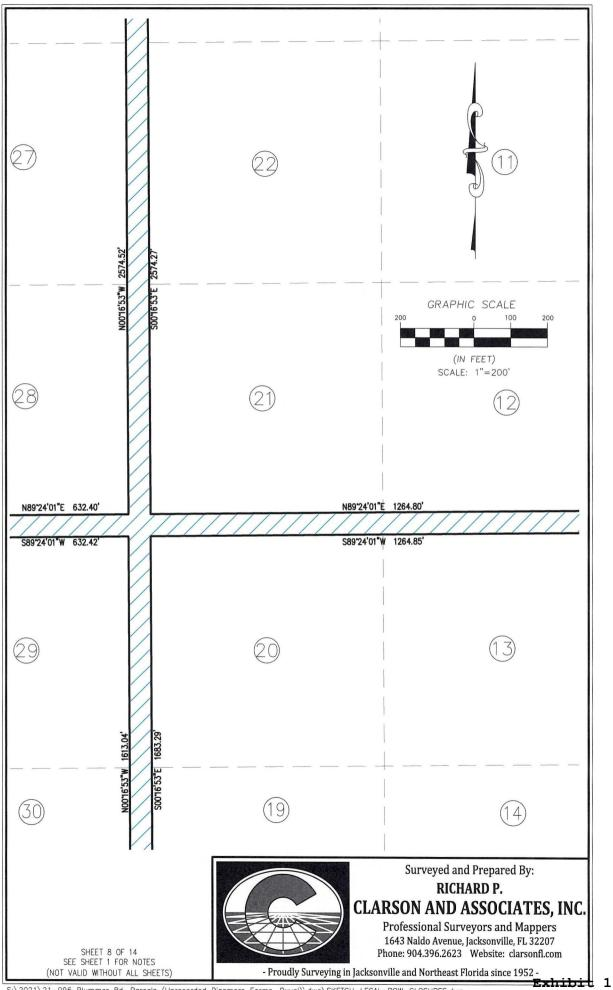
Page 7 of 18



Page 8 of 18

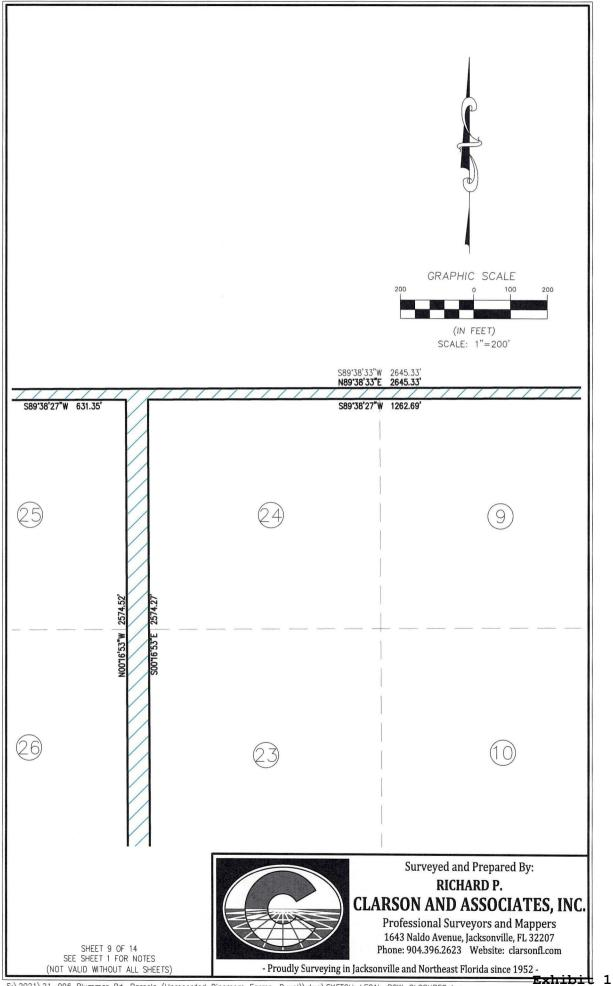


Page 9 of 18

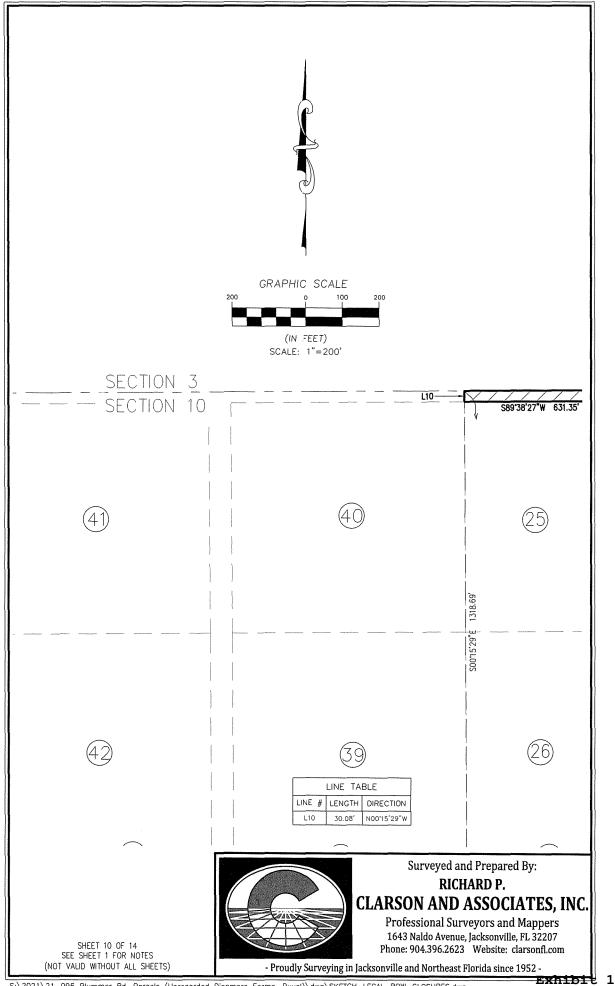


S:\2021\21-096 Plummer Rd. Parcels (Unrecorded Dinsmore Farms, Duval)\dwg\SKETCH-LEGAL-ROW-CLOSURES.dwg

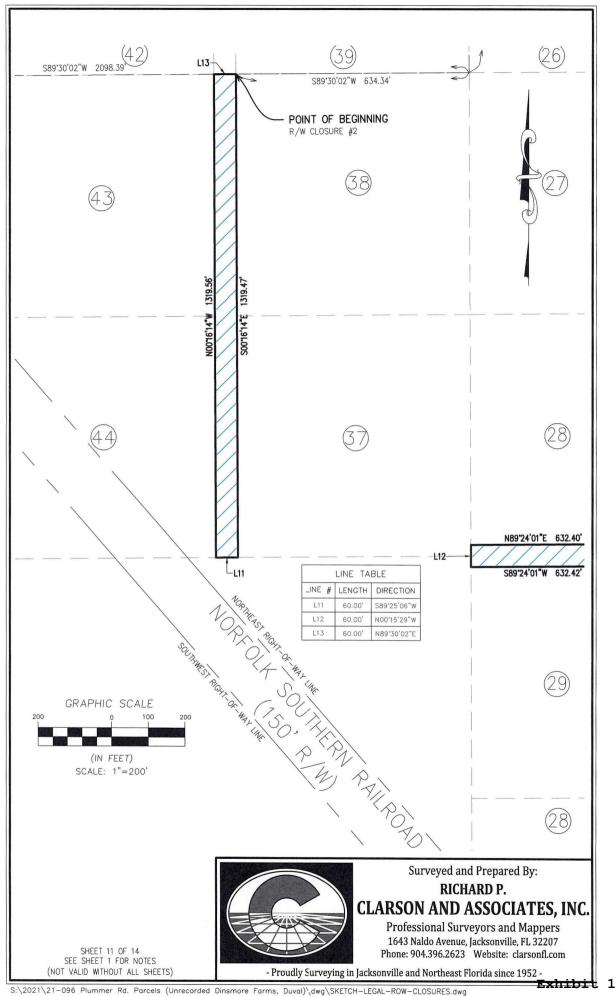
Page 10 of 18



Page 11 of 18

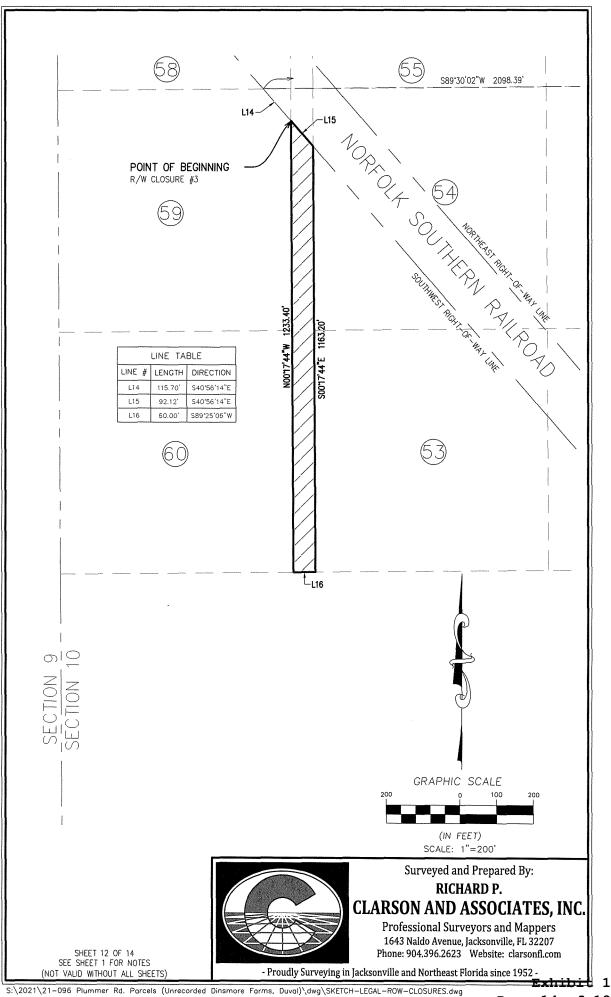


Page 12 of 18



Page 13 of 18

Pa



Page 14 of 18

RIGHT-OF-WAYS LYING IN SECTIONS 2, 10, 11 AND 41, TOWNSHIP 1 SOUTH, PANGE 25 EAST ACCORDING TO THE DINSMORE COMPANY'S OFFICIAL MAP OF DINSMORE AND DINSMORE FARMS, PREPARED AUGUST, 1933, UNDER DIRECTION OF ROBERT M. ANGAS, CIVIL ENGINEER, ALL IN DUVAL COUNTY, FLORIDA AND BEING MORE PARTICULARLY DESCRIBED AS FOLLOWS:

RIGHT-OF-WAY CLOSURE #1

FOR A POINT OF BEGINNING, COMMENCE AT THE NORTHWEST CORNER OF SECTION 11, TOWNSHIP 1 SOUTH, RANGE 25 EAST OF SAID DUVAL COUNTY; THENCE FOR A POINT OF BEGINNING, COMMENCE AT THE NORTHWEST CORNER OF SECTION 11, TOWNSHIP 1 SOUTH, RANGE 25 EAST OF SAID DUVAL COUNTY; THENCE EAST ALONG THE NORTH LINE OF SAID SECTION 11, NORTH 89' 04' 50" EAST, A DISTANCE OF 581.89 FEET, TO ITS INTERSECTION WITH THE NORTHWEST LINE OF SECTION 41; THENCE NORTHEASTERLY ALONG THE NORTHWEST LINE OF SAID SECTION 41, NORTH 45' 00' 54" EAST, A DISTANCE OF 43.14 FEET TO THE SOUTHWEST CORNER OF FARM 49, SECTION 2 OF SAID DINSMORE FARMS; THENCE NORTH 89' 04' 50" EAST, ALONG THE SOUTH LINE OF SAID FARM 49 AND FARM 48, SECTION 2 OF SAID DINSMORE FARMS, A DISTANCE OF 1,179.51 FEET TO THE NORTHWEST LINE OF TRACT "A", AS SHOWN ON THE PLAT OF BRANDON CHASE, AS RECORDED IN PLAT BOOK 55, PAGE 13 OF THE CURRENT PUBLIC RECORDS OF SAID COUNTY, THENCE SOUTHWESTERLY ALONG NORTHWEST LINE OF SAID TRACT "A", SOUTH 34' 05' 15" WEST, A DISTANCE OF 30.75 FEET TO A POINT ON THE NORTH LINE OF LINE OF LOT 1 A SSHOWN ON THE PLAT OF SAID BRANDON CHASE; THENCE ALONG THE NORTH LINE OF SAID LOT 1, SOUTH 89' 36' 31" WEST, A DISTANCE OF 405.07 FEET TO THE NORTHWEST CORNER OF SAID LOT 1; THENCE ALONG THE WEST LINE OF SAID LOT 1, SOUTH 89' 36' 31" WEST, A DISTANCE OF 38.53 FEET TO THE NORTHWEST CORNER OF SAID LOT 1; THENCE ALONG THE WEST LINE OF SAID LOT 1, SOUTH 00' 10' 43" WEST, A DISTANCE OF 58.40 FEAT TO THE NORTHWEST CORNER OF SAID LOT 1; THENCE SOUTH 89' 04' 50" WEST ALONG THE NORTH LINE OF SAID LOT 1, SOUTH 00' 10' 43" WEST, A DISTANCE OF 58.42 FEET TO THE NORTHWEST CORNER OF SAID LOT 1; THENCE SOUTH 89' 04' 50" WEST ALONG THE NORTH LINE OF SAID FARM 56, A DISTANCE OF 58.42 FEET TO THE NORTHWEST CORNER OF SAID LOT 1; THENCE OF DEPARTURE SAID LORT 1, SOUTH 00' 10' 43" WEST, A DISTANCE OF 58.42 FEET TO THE NORTHWEST CORNER OF SAID LOT 1; THENCE SOUTH 89' 04' 50" WEST ALONG THE NORTH LINE OF SAID FARM 56, A DISTANCE OF 58.42 FEET TO THE NORTHWEST CORNER OF SAID LOT 1; THENCE OF DEPARTURE SAID LORT SAID LORT IN LINE OF SAID FARM 56. THE NORTHWEST CORNER OF SAID FARM 56; THENCE DEPARTING SAID NORTHWEST CORNER, SOUTH 00' 05' 10" EAST ALONG THE WESTERLY LINES OF SAID FARMS 56, 55, 54, AND 53, SECTION 11, A DISTANCE OF 2,570.53 FEET TO THE SOUTHWEST CORNER OF SAID FARM 53; THENCE DEPARTING SAID SOUTHWEST CORNER, NORTH AND 35, SECTION 11, A DISTANCE OF 2,570.55 FEET 10 THE SOUTHWEST CORNER OF SAID FARM 55; THENCE DEPARTING SAID SOUTHWEST CORNER, NORTH 89' 26' 06" EAST, ALONG THE SOUTH LINE OF SAID FARM 53, A DISTANCE OF 642.68 FEET TO THE SOUTHEAST CORNER OF SAID FARM 52; SECTION 11; THENCE DEPARTING SAID SOUTHEAST CORNER, SOUTH 00' 10' 43" WEST, A DISTANCE OF 60.01 FEET TO THE NORTHEAST CORNER OF FARM 52, SECTION 11; THENCE DEPARTING SAID NORTHEAST CORNER, SOUTH 00' 10' 43" WEST, A DISTANCE OF 60.01 FEET TO THE NORTHEAST CORNER OF FARM 52, SECTION 11; THENCE DEPARTING SAID NORTHEAST CORNER, SOUTH 89' 26' 06" WEST, ALONG THE NORTH LINE OF SAID FARM 52, A DISTANCE OF 642.40 FEET TO THE NORTHWEST CORNER OF SAID FARM 52; THENCE DEPARTING SAID NORTHWEST CORNER, SOUTH 00' 05' 10" EAST, ALONG THE WEST LINES OF SAID FARM 52, AND FARM 51, SECTION 11, A DISTANCE OF 1,291.73 FEET TO THE SOUTHWEST CORNER OF SAID FARM 51; THENCE DEPARTING SAID SOUTHWEST CORNER, SOUTH 89' 25' 13" WEST, A DISTANCE OF 60.00 FFFT TO THE SOUTHWEST CORNER OF SAID FARM 52, SECTION 44, THENES FOR SAID SOUTHWEST CORNER, SOUTH 89' 25' 13" WEST, A DISTANCE OF 60.00 FEET TO THE SOUTHEAST CORNER OF SAID FARM 62, SECTION 11; THENCE DEPARTING SAID SOUTHEAST CORNER, NORTH 00" OS' 10" WEST, ALONG THE EAST LINE OF SAID FARM 62, AND FARM 61, SECTION 11, A DISTANCE OF 1,291.75 FEET TO THE NORTHEAST CORNER OF SAID FARM 61; THENCE DEPARTING SAID NORTHEAST CORNER, SOUTH 89 26 06" WEST, ALONG THE NORTH LINE OF SAID FARM 61, A DISTANCE OF 616.04 FEET; THENCE CONTINUE ALONG THE NORTH LINE OF SAID FARM 61 AND THE NORTH LINE OF FARM 4, SECTION 10, SOUTH 89: 24' 01" WEST, A DISTANCE OF 658.80 FEET TO THE NORTHWEST CORNER OF SAID FARM 4; THENCE DEPARTING SAID NORTHWEST CORNER, SOUTH 00: 19' 41" EAST, ALONG THE WEST LINE OF FARM 4 AND FARM 3, SECTION 10, A DISTANCE OF 1,292.16 FEET TO THE SOUTHWEST CORNER OF SAID FARM 3; THENCE DEPARTING SAID SOUTHWEST CORNER, SOUTH 89' 22' 25" WEST, A DISTANCE OF 60.00 FEET TO THE SOUTHEAST CORNER OF FARM 14, SECTION 10; THENCE DEPARTING SAID SOUTHEAST CORNER, NORTH 00' 19' 41" WEST, ALONG THE EAST LINE OF SAID FARM 14 AND FARM 13, SECTION 10, A DISTANCE OF 1,292.19 FEET TO THE NORTHEAST CORNER OF SAID FARM 13, THENCE DEPARTING SAID NORTHEAST CORNER, SOUTH 89' 24' 01" WEST, ALONG THE NORTH LINE OF SAID FARM 13 AND FARM 20, SECTION 10, A DISTANCE OF 1.264.85 FEET TO THE NORTHWEST CORNER OF FARM 20; THENCE DEPARTING SAID NORTHWEST CORNER, SOUTH OU 16 537 EAST, ALONG THE WEST LINE OF SAID FARM 20 AND FARMS 19 AND 18, SECTION 10, A DISTANCE OF 1.683.29 FEET TO A POINT ON THE NORTHEAST RIGHT-OF-WAY LINE OF NORTOLK SOUTHERN RAILROAD; THENCE ALONG THE NORTHEAST RIGHT-OF-WAY LINE OF SAID NORTOLK SOUTHERN RAILROAD, NORTH 40° 54' 59" WEST, A DISTANCE OF 92.13 FEET TO ITS INTERSECTION WITH THE EAST LINE OF FARM 31, SECTION 10; THENCE DEPARTING NORTHEAST REGHT-OF-WAY LINE OF SAID NORFOLK SOUTHERN RAILROAD, NORTH OU 16' 53' WEST, ALONG THE EAST LINE OF SAID FARM 31 AND FARMS 30 AND 29, SECTION 10; A DISTANCE OF 1,613.04 FEET TO THE NORTHEAST CORNER OF SAID FARM 29; THENCE DEPARTING SAID NORTHEAST CORNER, SOUTH 89' 24' 01'' WEST, ALONG THE NORTH LINE OF SAID FARM 29, A DISTANCE OF 632,42 FEET TO THE NORTHWEST CORNER OF SAID FARM 29; THENCE DEPARTING SAID NORTHWEST CORNER, NORTH 00 15' 29' WEST, A DISTANCE OF 60.00 FEET TO THE SOUTHWEST CORNER OF FARM 28, SECTION 10; THENCE DEPARTING SAID SOUTHWEST CORNER, NORTH 89' 24' 01" EAST, ALONG THE SOUTH LINE OF SAID FARM 28, A DISTANCE OF 632.40 FEET TO THE SOUTHEAST CORNER OF SAID FARM 28; THENCE DEPARTING SAID SOUTHEAST CORNER, NORTH 00' 16' 53" WEST, ALONG THE EAST LINE OF SAID FARM 28 AND FARMS 27, 26, AND 25, SECTION 10. A DISTANCE OF 2,574-52 FEET TO THE NORTHEAST CORNER OF SALE FARM 25; THENCE DEPARTING SAID NORTHEAST CORNER, SOUTH 89: 38 27" WEST, ALONG THE NORTH LINE OF SAID FARM 25, A DISTANCE OF 631.35 FEET TO THE NORTH LINE OF SAID FARM 25; THENCE DEPARTING SAID NORTHWEST CORNER, NORTH ON 15' 29" WEST, A DISTANCE OF 30.08 FEET TO THE THE NORTH LINE OF SAID SECTION 10; THENCE NORTH 89: 38' 33" EAST, ALONG THE NORTH LINE OF SAID SECTION 10, A DISTANCE OF 26.46.33 FEET TO THE FORTH LINE OF SAID SECTION 10; THENCE NORTH 89: 38' 33" EAST,

## LESS & EXCEPT AREA "A"

FARMS 5, 6, 7 AND 8, SECTION 10 AND FARMS 57, 58, 59 AND 60, SECTION 11 ACCORDING TO THE DINSMORE COMPANY'S OFFICIAL MAP OF DINSMORE AND DINSMORE FARMS, PREPARED AUGUST, 1933, UNDER DIRECTION OF ROBERT M. ANGAS, CIVIL ENGINEER, ALL IN DUVAL COUNTY, FLORIDA AND BEING MORE PARTICULARLY DESCRIBED AS FOLLOWS:

PARTICULARLY DESCRIBED AS FOLLOWS: FOR A POINT OF REFERENCE, COMMENCE AT THE NORTHWEST CORNER OF SECTION 11, TOWNSHIP 1 SOUTH, RANGE 25 EAST OF SAID DUVAL COUNTY; THENCE ALONG THE WEST LINE OF SAID SECTION 11, SOUTH 00' 21' 04" EAST, A DISTANCE OF 30.01 FEET TO THE NORTHEAST CORNER OF FARM 8, SECTION 10, AND THE POINT OF BECENNING; THENCE DEPARTING SAID NORTHEAST CORNER, SOUTH 89' 38' 27" WEST, A DISTANCE OF 631.35 FEET TO THE NORTHWEST CORNER OF SAID FARM 8, ALSO KNOWN AS REFERENCE POINT "A"; THENCE DEPARTING SAID NORTHWEST CORNER, SOUTH 00' 19' 41" EAST, ALONG THE WEST LINES OF SAID FARM 8, AND 7, 6, AND 5, SECTION 10, A DISTANCE OF 2,568.71 FEET TO THE SOUTHWEST CORNER OF SAID FARM 5, THENCE DEPARTING SAID SOUTHWEST CORNER, NORTH 89' 24' 01" EAST, ALONG THE SOUTH LINES OF SAID FARM 5 AND FARM 60, SECTION 10, A DISTANCE OF 658.52 FEET; THENCE NORTHWEST CORNER, NORTH 89' 24' 01" EAST, ALONG THE SOUTH LINES OF SAID FARM 5 AND FARM 60, SECTION 10, A DISTANCE OF 658.52 FEET; THENCE NORTH 89' 26' 06' EAST, A DISTANCE OF 616.57 FEET TO THE SOUTHEAST CORNER OF SAID FARM 60, SECTION 11; THENCE DEPARTING SAID SOUTHEAST CORNER, NORTH 00' 05' 10" WEST, ALONG THE EAST LINE OF SAID FARM 60 AND FARMS 59, 58, AND 57, SECTION 11, A DISTANCE OF 2570.16 FEET TO THE NORTHEAST CORNER OF SAID FARM 57; THENCE DEPARTING SAID NORTHEAST CORNER, SOUTH 89' 04' 50" WEST, ALONG THE NORTH LINE OF SAID FARM 57, A DISTANCE OF 654.62 FEET TO THE POINT OF BEGINNING.

### LESS & EXCEPT AREA "B

FARMS 9, 10, 11, 12, 21, 22, 23 AND 24, SECTION 10 ACCORDING TO THE DINSMORE COMPANY'S OFFICIAL MAP OF DINSMORE AND DINSMORE FARMS, PREPARED AUGUST, 1933, UNDER DIRECTION OF ROBERT M. ANGAS, CIVIL ENGINEER, ALL IN DUVAL COUNTY, FLORIDA AND BEING MORE PARTICULARLY DESCRIBED AS FOLLOWS-

FOLLOWS: FOR A POINT OF REFERENCE, COMMENCE AT THE AFOREMENTIONED REFERENCE POINT "A"; THENCE DEPARTING SAID REFERENCE POINT "A", SOUTH 89' 38' 27" WEST, A DISTANCE OF 60.00 FEET TO THE NORTHEAST CORNER OF FARM 9, SECTION 10 AND THE POINT OF BEGINNING; THENCE DEPARTING SAID NORTHEAST CORNER, SOUTH 89' 38' 27" WEST, ALONG THE NORTH LINES OF SAID FARM 9 AND FARM 24, SECTION 10, A DISTANCE OF 1,262.69 FEET TO THE NORTHWEST CORNER OF SAID FARM 24; THENCE DEPARTING SAID NORTHWEST CORNER, SOUTH 00' 16' 53" EAST, ALONG THE WEST LINES OF SAID FARM 24 AND FARMS 23, 22, AND 21, SECTION 10, A DISTANCE OF 2,574.27 FEET TO THE SOUTHWEST CORNER OF SAID FARM 21; THENCE DEPARTING SAID SOUTHWEST CORNER, NORTH 89' 24' 01" EAST, ALONG THE SOUTH LINES OF SAID FARM 21 AND FARM 22, SECTION 10, A DISTANCE OF 1,264.80 FEET TO THE SOUTHWEST CORNER OF SAID FARM 12; THENCE DEPARTING SAID SOUTHEAST CORNER, NORTH 00' 19' 41" EAST, ALONG THE EAST LINES OF SAID FARM 12 AND FARMS 11, 10, AND 9, SECTION 10, A DISTANCE OF 2,568.96 FEET TO THE NORTHEAST CORNER OF SAID FARM 9 AND THE POINT OF BEGINNING.

SHEET 13 OF 14 SEE SHEET 1 FOR NOTES (NOT VALID WITHOUT ALL SHEETS) - Proudly Surveying in Jacksonville and Northeast Florida since 1952 -

S:\2021\21-096 Plummer Rd. Parcels (Unrecorded Dinsmore Farms, Duval)\dwg\SKETCH-LEGAL-ROW-CLOSURES.dwg

1



**RICHARD P.** CLARSON AND ASSOCIATES, INC.

Professional Surveyors and Mappers 1643 Naldo Avenue, Jacksonville, FL 32207 Phone: 904.396.2623 Website: clarsonfl.com

Surveyed and Prepared By:

#### TOGETHER WITH

RIGHT-OF-WAY LYING IN SECTION 10, TOWNSHIP 1 SOUTH, RANGE 25 EAST ACCORDING TO THE DINSMORE COMPANY'S OFFICIAL MAP OF DINSMORE AND DINSMORE FARMS, PREPARED AUGUST, 1933, UNDER DIRECTION OF ROBERT M ANGAS, CIVIL ENGINEER, ALL IN DUVAL COUNTY, FLORIDA AND BEING MORE PARTICULARLY DESCRIBED AS FOLLOWS:

## RIGHT-OF-WAY CLOSURE #2


FOR A POINT OF REFERENCE, COMMENCE AT THE NORTHWEST CORNER OF SECTION 11, TOWNSHIP 1 SOUTH, RANGE 25 EAST OF SAID DUVAL COUNTY; FOR A POINT OF REFERENCE, COMMENCE AT THE NORTHWEST CORNER OF SECTION 11, TOWNSHIP 1 SOUTH, RANGE 25 EAST OF SAID DUVAL COUNTY; THENCE WEST ALONG THE NORTH LINE OF SECTION 10, SOUTH 89' 38' 33" WEST, A DISTANCE OF 2,645.33 FEET; THENCE DEPARTING THE NORTH LINE OF SAID SECTION 10, SOUTH 00' 15' 29" EAST, ALONG THE WEST LINE OF SAID FARMS 25 AND 26, SECTION 10, A DISTANCE OF 1,318.69 FEET, TO THE SOUTHWEST CORNER OF SAID FARM 26; THENCE DEPARTING SAID SOUTHWEST CORNER, SOUTH 89' 30' 02" WEST, ALONG THE NORTH LINE OF SAID FARM 38, SECTION 10, A DISTANCE OF 634.34 FEET TO THE NORTHWEST CORNER OF FARM 38 AND THE POINT OF BEGINNING; THENCE DEPARTING SAID NORTHWEST CORNER, SOUTH 00' 16' 14" EAST, ALONG THE WEST LINES OF SAID FARM 38 AND FARM 37, SECTION 10, A DISTANCE OF 1,319.47 FEET TO THE SOUTHWEST CORNER OF SAID FARM 37; THENCE DEPARTING SAID SOUTHWEST CORNER SOUTH 89' 25' 06" WEST, A DISTANCE OF 60.00 FEET TO THE SOUTHWEST CORNER OF FARM 44, SECTION 10, THENCE NORTH 00' 16' 14" WEST, ALONG THE EAST LINE OF SAID FARM 44 AND FARM 43, SECTION 10, A DISTANCE OF 1,319.56 FEET, TO THE NORTHEAST CORNER OF SAID FARM 43; THENCE DEPARTING SAID NORTHEAST CORNER, NORTH 89' 30' 02" EAST, A DISTANCE OF 1,319.56 FEET, TO THE NORTHEAST CORNER OF SAID FARM 43; THENCE DEPARTING SAID NORTHEAST CORNER, NORTH 89' 30' 02" EAST, A DISTANCE OF 1,319.56 FEET, TO THE NORTHEAST CORNER OF SAID FARM 43; THENCE DEPARTING SAID NORTHEAST CORNER, NORTH 89' 30' 02" EAST, A DISTANCE OF 1,319.56 FEET, TO THE POINT OF BEGINNING. 60.00 FEET, TO THE POINT OF BEGINNING.

## TOGETHER WITH

RIGHT-OF-WAY LYING IN SECTION 10, TOWNSHIP 1 SOUTH, RANGE 25 EAST ACCORDING TO THE DINSMORE COMPANY'S OFFICIAL MAP OF DINSMORE AND DINSMORE FARMS, PREPARED AUGUST, 1933, UNDER DIRECTION OF ROBERT M. ANGAS, CIVIL ENGINEER, ALL IN DUVAL COUNTY, FLORIDA AND BEING MORE PARTICULARLY DESCRIBED AS FOLLOWS:

# RIGHT-OF-WAY CLOSURE #3

FOR A POINT OF REFERENCE, COMMENCE AT THE NORTHWEST CORNER OF SECTION 11, TOWNSHIP 1 SOUTH, RANGE 25 EAST OF SAID DUVAL COUNTY; THENCE WEST ALONG THE NORTH LINE OF SAID SECTION 11 SOUTH 89' 38' 33" WEST, A DISTANCE OF 2,645,33 FEET; THENCE DEPARTING THE NORTH LINE OF SAID SECTION 10, SOUTH 00' 15' 29" EAST, ALONG THE WEST LINE OF FARM 25 AND FARM 26, SECTION 10, A DISTANCE OF 1,318.69 FEET, TO THE SOUTHWEST CORNER OF SAID FARM 26; THENCE DEPARTING SAID SOUTHWEST CORNER, SOUTH 89' 30' 02" WEST, A DISTANCE OF 2,098.39 FEET TO A POINT SOUTHWEST CONTREX OF SAID FARM 26; THENCE DEPARTING SAID SOUTHWEST CONTREX, SOUTH 89 30 02 WEST, A DISTANCE OF 2,098,39 FEET TO A POINT ON THE SOUTHWEST RIGHT-OF-WAY LINE OF NORFOLK SOUTHERN RALROAD; THENCE ALONG SAID SOUTHWEST RIGHT-OF-WAY LINE, SOUTH 40° 56' 14" EAST, A DISTANCE OF 115.70 FEET TO THE POINT OF BEGINNING; THENCE CONTINUING ALONG SAID SOUTHWEST RIGHT-OF-WAY LINE, SOUTH 40° 56' 14" EAST, A DISTANCE OF 92.12 FEET TO THE POINT OF BEGINNING; THENCE CONTINUING ALONG SAID SOUTHWEST RIGHT-OF-WAY LINE, SOUTH 40° 56' 14" EAST, A DISTANCE OF 92.12 FEET TO TS INTERSECTION WITH THE WEST LINE OF FARM 54, SECTION 10; THENCE SOUTH 00° 17' 44" EAST, ALONG THE WEST LINES OF FARM 54 AND FARM 53, A DISTANCE OF 1,163.20 FEET TO THE SOUTHWEST CORNER OF SAID FARM 53; THENCE DEPARTING SAID SOUTHWEST CORNER SOUTH 89° 25' OG" WEST, A DISTANCE OF 60.00 FEET TO THE SOUTHACST CORNER OF FARM 60, NOT HAVE 00' 17' 44" WEST, ALONG THE EAST LINES OF SAID FARM 60 AND FARM 59, SECTION 10, A DISTANCE OF 1,233.40 FEET, TO THE POINT OF BEGINNING.



SHEET 14 OF 14 SEE SHEET 1 FOR NOTES (NOT VALID WITHOUT ALL SHEETS)

- Proudly Surveying in Jacksonville and Northeast Florida since 1952 -Exhibit 1

Surveyed and Prepared By: **RICHARD P.** 

**Professional Surveyors and Mappers** 1643 Naldo Avenue, Jacksonville, FL 32207

Phone: 904.396.2623 Website: clarsonfl.com

RIGHT-OF-WAYS LYING IN SECTIONS 2, 10, 11 AND 41, TOWNSHIP 1 SOUTH, RANGE 25 EAST ACCORDING TO THE DINSMORE COMPANY'S OFFICIAL MAP OF DINSMORE AND DINSMORE FARMS, PREPARED AUGUST, 1933, UNDER DIRECTION OF ROBERT M. ANGAS, CIVIL ENGINEER, ALL IN DUVAL COUNTY, FLORIDA AND BEING MORE PARTICULARLY DESCRIBED AS FOLLOWS:

## RIGHT-OF-WAY CLOSURE #1

FOR A POINT OF BEGINNING, COMMENCE AT THE NORTHWEST CORNER OF SECTION 11, TOWNSHIP 1 SOUTH, RANGE 25 EAST OF SAID DUVAL COUNTY; THENCE EAST ALONG THE NORTH LINE OF SAID SECTION 11, NORTH 89 04' 50' EAST, A DISTANCE OF 581.89 FEET, TO ITS INTERSECTION WITH THE NORTHWEST LINE OF SECTION 41; THENCE NORTHEASTERLY ALONG THE NORTHWEST LINE OF SAID SECTION 41, NORTH 45' 00' 54" EAST, A DISTANCE OF 43.14 FEET TO THE SOUTHWEST CORNER OF FARM 49, SECTION 2 OF SAID DINSMORE FARMS; THENCE NORTH 89' 04' 50" EAST, ALONG THE SOUTH LINE OF SAID FARM 49 AND SOUTHWEST CORNER OF FARM 49, SECTION 2 OF SAID DINSMORE FARMS; THENCE NORTH 89: 04' 50" EAST, ALONG THE SOUTH LINE OF SAID FARM 49 AND FARM 48, SECTION 2 OF SAID DINSMORE FARMS, A DISTANCE OF 1,179.51 FEET TO THE NORTHWEST LINE OF TRACT "A", AS SHOWN ON THE PLAT OF BRANDON CHASE, AS RECORDED IN PLAT BOOK 55, PAGE 13 OF THE CURRENT PUBLIC RECORDS OF SAID COUNTY, THENCE SOUTHWESTELY ALONG NORTHWEST LINE OF SAID TRACT "A", SOUTH 34' 05' 15" WEST, A DISTANCE OF 30.78 FEET TO A POINT ON THE NORTH LINE OF LOT 1 AS SHOWN ON THE PLAT OF SAID BRANDON CHASE; AS LADING THENORTH LINE OF SAID COUNTY, THENCE SOUTHWESTELY ALONG THE NORTH LINE OF SAID COUNTY, THENCE SOUTHWEST CORNER OF SAID COUNTY, THENCE SOUTHWEST LINE OF SAID COUNTY, THENCE SOUTHWEST LINE OF SAID COUNTY, THENCE SOUTHWEST CORNER OF SAID BRANDON CHASE; THENCE ALONG THE NORTH LINE OF SAID LOT 1, SOUTH 89' 36' 31" WEST, A DISTANCE OF 405.07 FEET TO THE NORTHWEST CORNER OF SAID DATI, THENCE ALONG THE WEST LUNE OF SAID LOT 1, SOUTH 00' 14''' WEST, A DISTANCE OF 645.62 FEET TO THE NORTHWEST CORNER OF SAID FARM 56, SECTION 11; THENCE ALONG THE WEST LINE OF SAID LOT 1, SOUTH 00' 05' 10" EAST ALONG THE WESTERLY LINES OF SAID FARM 56, 55, 54, AND 53, SECTION 11; THENCE DEPARTING SAID NORTHWEST CORNER OF SAID FARM 56; THENCE DEPARTING SAID NORTHWEST CORNER OF SAID FARM 56; THENCE DEPARTING SAID NORTHWEST CORNER OF 60.01 FEET TO THE NORTHWEST CORNER OF SAID FARM 53; THENCE MEEST CORNER, SOUTH 00' 05' 10" EAST ALONG THE SOUTHEAST CORNER, NORTH 89' 26' 66" EAST, ALONG THE SOUTH LINE OF SAID FARM 53; THENCE DEPARTING SAID SOUTHWEST CORNER, SOUTH 00' 05' 10'' EAST ALONG THE WESTERLY LINES OF SAID FARM 53; THENCE DEPARTING SAID SOUTHWEST CORNER OF 60.01 FEET TO THE NORTHWEST CORNER OF SAID FARM 53; THENCE DEPARTING SAID SOUTH LINE OF SAID FARM 53; THENCE DEPARTING SAID SOUTH US OF SAID FARM 53; THENCE DEPARTING SAID NORTHEAST CORNER, SOUTH 00' 05' 10'' FAST ALONG THE ASCLORNER OF FARM 52, SECTION 11; THENCE DEPARTING SAID NORTHEAST CORNER, SOUTH 00' 10' 43''' WEST, A DISTANCE DEPARTING SAID NORTHEAST CORNER, SOUTH 89' 26' 06" WEST, ALONG THE NORTH LINE OF SAID FARM 52, A DISTANCE OF 642.40 FEET TO THE NORTHWEST CORNER OF SAID FARM 52; THENCE DEPARTING SAID NORTHWEST CORNER, SOUTH 00' 05' 10" EAST, ALONG THE WEST LINES OF SAID FARM 52, AND FARM 51, SECTION 11, A DISTANCE OF 1,291.73 FEET TO THE SOUTHWEST CORNER OF SAID FARM 51; THENCE DEPARTING SAID SOUTHWEST CORNER, NORTH 89' 25' 13" WEST, A DISTANCE OF 60.00 FEET TO THE SOUTHEAST CORNER OF SAID FARM 52, SECTION 11; THENCE DEPARTING SAID SOUTHEAST CORNER, NORTH 90' 25' 10" WEST, ALONG THE EAST LINE OF SAID FARM 62, AND FARM 61, SECTION 11, A DISTANCE OF 1,291.75 FEET TO THE NORTHEAST CORNER, SOUTH 89' 26' 06" WEST, ALONG THE NORTH LINE OF SAID FARM 61, AND THE NORTH LINE OF FARM 4, SECTION 10, SOUTH 89' 24' 01" WEST, ALDISTANCE OF 658.80 FEET TO THE NORTH LINE OF SAID FARM 61 AND THE NORTH LINE OF FARM 4, SECTION 10, SOUTH 89' 24' 01" WEST, ALONG THE WORTH LINE OF FARM 4, THENCE DEPARTING SAID NORTHWEST CORNER, SOUTH 89' 24' 01" WEST, ALONG THE WORTH LINE OF FARM 4, SECTION 10, SOUTH 89' 24' 01" WEST, ALONG THE WEST LINE OF FARM 4 AND FARM 3, SECTION 10, A DISTANCE OF 1,292.16 FEET TO THE SOUTHWEST CORNER, SOUTH 00' 19' 41" EAST, ALONG THE WEST LINE OF FARM 4 AND FARM 3, SECTION 10, A DISTANCE OF 60.00 FEET TO THE SOUTHEAST CORNER OF SAID FARM 3; THENCE DEPARTING SAID SOUTHEAST CORNER, NORTH 00' 19' 41" WEST, ALONG THE EAST LINE OF 5AID FARM 14, ANC FARM 13, SECTION 10, A DISTANCE OF 1,292.19 FEET TO THE NORTHEAST CORNER OF SAID FARM 13, THENCE DEPARTING SAID NORTHWEST CORNER OF FARM 14, SECTION 10; THENCE DEPARTING SAID SOUTHEAST CORNER OF 1,202.19 FEET TO THE NORTHEAST CORNER OF FARM 14, SECTION 10; THENCE DEPARTING SAID SOUTHEAST CORNER NORTH 00' 19' 41" WEST, ALONG THE EAST LINE OF SAID FARM 14, ANC FARM 13, SECTION 10, A DISTANCE OF 1,292.19 FEET TO THE NORTHEAST CORNER OF SAID FARM 13, THENCE DEPARTING SAID NORTHWEST CORNER, SOUTH 00' 16' 53" EAST, ALONG THE WEST LINE OF SAID FARM 10 AND FARMS 10 AND FARM 20; THENCE DEPARTING RIGHT-OF-WAY UNE OF NORFOLK SOUTHERN RAILROAD; THENCE ALONG THÉ NORTHEAST RIGHT-OF-WAY LINE OF SAID NORFOLK SOUTHERN RAILROAD, NORTH 40° 54' 59" WEST, A DISTANCE OF 92.13 FEET TO ITS INTERSECTION WITH THE EAST LINE OF FARM 31, SECTION 10; THENCE DEPARTING NORTHEAST RIGHT-OF-WAY LINE OF SAID NORTOLK SOUTHERN RAILROAD, NORTH OD' 16' 53" WEST, ALONG THE EAST LINE OF SAID FARM 31 AND FARKS 30 AND 29, SECTION 10; A DISTANCE OF 1,613.04 FEET TO THE NORTHEAST CORNER OF SAID FARM 29; THENCE DEPARTING SAID NORTHEAST CORNER, SOUTH 89° 24' 01" WEST, ALONG THE NORTH LINE OF SAID FARM 29, A DISTANCE OF 632,42 FEET TO THE NORTHWEST CORNER OF SAID FARM 29; THENCE DEPARTING SAID NORTHWEST CORNER, NORTH 00° 15' 29" WEST, A DISTANCE OF 60.00 FEET TO THE NORTHWEST CORNER OF FARM 28, SECTION 10; THENCE DEPARTING SAID SOUTHWEST CORNER, NORTH 00° 15' 29" WEST, A DISTANCE OF 60.00 FEET TO THE SOUTHWEST CORNER OF FARM 28, SECTION 10; THENCE DEPARTING SAID SOUTHWEST CORNER, NORTH 00° 15' 29" WEST, A DISTANCE OF 60.00 FEET TO THE SOUTHWEST CORNER OF FARM 28, SECTION 10; THENCE DEPARTING SAID SOUTHWEST CORNER, NORTH 89° 24' 01" EAST, ALONG THE SOUTH LINE OF SAID FARM 28, A DISTANCE OF 632.40 FEET TO THE SOUTHWEST CORNER OF SAID FARM 27, 26, AND 25, SECTION 10, A DISTANCE OF 2,574.52 FEET TO THE NORTHEAST CORNER OF SAID FARM 28, AND FARMS 27, 26, AND 25, SECTION 10, A DISTANCE OF 2,574.52 FEET TO THE NORTHEAST CORNER OF SAID FARM 25, A DISTANCE OF 63.135 FEET TO THE NORTHEST CORNER OF SAID FARM 28, 27" WEST, ALONG THE NORTH LINE OF SAID FARM 25, A DISTANCE OF 30.08 FEET TO THE NORTHEST CORNER OF SAID FARM 28, 33" EAST, ALONG THE NORTH LINE OF SAID SECTION 10, A DISTANCE OF 30.08 FEET TO THE NORTHEST CORNER OF SAID SECTION 10; THENCE NORTH 89' 38' 33" EAST, ALONG THE NORTH LINE OF SAID SECTION 10, A DISTANCE OF 2,645.33 FEET TO THE NORTHEST CORNER OF SAID SECTION 10, THENCE NORTH 89' 38' 33" EAST, ALONG THE NORTH LINE OF SAID SECTION 10, A DISTANCE OF 2,645.33 FEET TO THE POINT OF BEGINNING.


### LESS & EXCEPT AREA "A"

FARMS 5, 6, 7 AND 8, SECTION 10 AND FARMS 57, 58, 59 AND 60, SECTION 11 ACCORDING TO THE DINSMORE COMPANY'S OFFICIAL MAP OF DINSMORE AND DINSMORE FARMS, PREPARED AUGUST, 1933, UNDER DIRECTION OF ROBERT M. ANGAS, CIVIL ENGINEER, ALL IN DUVAL COUNTY, FLORIDA AND BEING MORE PARTICULARLY DESCRIBED AS FOLLOWS: FOR A POINT OF REFERENCE, COMMENCE AT THE NORTHWEST CORNER OF SECTION 11, TOWNSHIP 1 SOUTH, RANGE 25 EAST OF SAID DUVAL COUNTY; THENCE ALONG THE WEST LINE OF SAID SECTION 11, SOUTH 00' 21' 04" EAST, A DISTANCE OF 30.01 FEET TO THE NORTHEAST CORNER OF FARM 8, SECTION 10, AND THE POINT OF BEGINNING; THENCE DEPARTING SAID NORTHEAST CORNER, SOUTH 89' 38' 27" WEST, A DISTANCE OF 631.35 FEET TO THE NORTHWEST CORNER OF SAID FARM 8, ALSO KNOWN AS REFERENCE POINT "A"; THENCE DEPARTING SAID NORTHWEST CORNER, SOUTH 00' 19' 41" EAST, ALONG THE WEST LINES OF SAID FARM 8, ALSO KNOWN AS REFERENCE POINT "A"; THENCE DEPARTING SAID NORTHWEST CORNER, SOUTH 00' 19' 41" EAST, ALONG THE WEST LINES OF SAID FARM 8, ALSO KNOWN AS REFERENCE POINT "A"; THENCE DEPARTING SAID NORTHWEST CORNER, SOUTH 00' 19' 41" EAST, ALONG THE WEST LINES OF SAID FARM 8, ALSO KNOWN AS REFERENCE POINT "A"; THENCE DEPARTING SAID NORTHWEST CORNER OF SAID FARM 5, THENCE DEPARTING SAID NORTH 89' 26' 06" EAST, A DISTANCE OF 616.57 FEET TO THE SOUTH LINES OF SAID FARM 60, SECTION 10, A DISTANCE OF 658.52 FEET; THENCE DOWNER, NORTH 89' 26' 06" EAST, A DISTANCE OF SAID FARM 60 AND FARM 60, SECTION 11; THENCE DEPARTING SAID SOUTHEAST CORNER, NORTH 00' 05' 10" WEST, ALONG THE EAST LINE OF SAID FARM 60 AND FARM 59, 58, AND 57, SECTION 11, A DISTANCE OF 2570.16 FEET TO THE NORTHEAST CORNER OF SAID FARM 57; THENCE DEPARTING SAID NORTHEAST CORNER, SOUTH 89' 04' 50" WEST, ALONG THE NORTH LINE OF SAID FARM 57, A DISTANCE OF 654.62 FEET TO THE POINT OF BEGINNING.

### LESS & EXCEPT AREA "B'

FARMS 9, 10, 11, 12, 21, 22, 23 AND 24, SECTION 10 ACCORDING TO THE DINSMORE COMPANY'S OFFICIAL MAP OF DINSMORE AND DINSMORE FARMS, PREPARED AUCUST, 1933, UNDER DIRECTION OF ROBERT M. ANGAS, CIVIL ENGINEER, ALL IN DUVAL COUNTY, FLORIDA AND BEING MORE PARTICULARLY DESCRIBED AS FOLLOWS

NORTH 89' 24' 01" EAST, ALONG THE SOUTH LINES OF SAID FARM 21 AND FARM 12, SECTION 10, A DISTANCE OF 1,264.80 FEET TO THE SOUTHEAST CORNER OF SAID FARM 12; THENCE DEPARTING SAID SOUTHEAST CORNER, NORTH 00' 19' 4'" EAST, ALONG THE EAST LINES OF SAID FARM 12 AND FARMS 11, 10, AND 9, SECTION 10, A DISTANCE OF 2,568.96 FEET TO THE NORTHEAST CORNER OF SAID FARM 9 AND THE POINT OF BEGINNING.



## TOGETHER WITH

RIGHT-OF-WAY LYING IN SECTION 10, TOWNSHIP 1 SOUTH, RANGE 25 EAST ACCORDING TO THE DINSMORE COMPANY'S OFFICIAL MAP OF DINSMORE AND DINSMORE FARMS, PREPARED AUGUST, 1933, UNDER DIRECTION OF ROBERT M. ANGAS, CIVIL ENGINEER, ALL IN DUVAL COUNTY, FLORIDA AND BEING MORE PARTICULARLY DESCRIBED AS FOLLOWS:

### RIGHT-OF-WAY CLOSURE #2


FOR A POINT OF REFERENCE, COMMENCE AT THE NORTHWEST CORNER OF SECTION 11, TOWNSHIP 1 SOUTH, RANGE 25 EAST OF SAID DUVAL COUNTY; THENCE WEST ALONG THE NORTH LINE OF SECTION 10, SOUTH 89' 38' 33" WEST, A DISTANCE OF 2,645.33 FEET; THENCE DEPARTING THE NORTH LINE OF SAID SECTION 10, SOUTH 00' 15' 29" EAST, ALONG THE WEST LINE OF SAID FARMS 25 AND 26, SECTION 10, A DISTANCE OF 1,318.69 FEET, TO THE SOUTHWEST CORNER OF SAID FARM 26; THENCE DEPARTING SAID SOUTHWEST CORNER, SOUTH 89' 30' 02" WEST, ALONG THE NORTH LINE OF SAID FARM 38, SECTION 10, A DISTANCE OF 634.34 FEET TO THE NORTHWEST CORNER OF FARM 38 AND THE POINT OF BEGINNING; THENCE DEPARTING SAID NORTHWEST CORNER, SOUTH 00' 16' 14" EAST, ALONG THE WEST LINES OF SAID FARM 38 AND FARM 37, SECTION 10, A DISTANCE OF 1,319.47 FEET TO THE SOUTHWEST CORNER OF SAID FARM 43; THENCE DEPARTING SAID SOUTHWEST CORNER SOUTH 89' 25' 06" WEST, A DISTANCE OF 61,319.47 FEET TO THE SOUTHWEST CORNER OF SAID FARM 44, SECTION 10, THENCE NORTH 05' 16' 14" WEST, ALONG THE EAST LINE 05' SAID FARM 38, SCHON 10, A DISTANCE OF 60.00 FEET TO THE SOUTHWEST CORNER OF FARM 44, SECTION 10, THENCE NORTH 05' 16' 14" WEST, ALONG THE EAST LINE OF SAID FARM 44 AND FARM 43, SECTION 10, THENCE NORTH 05' 16' 14" WEST CORNER OF FARM 44 AND FARM 43, SECTION 10, A DISTANCE OF 1,319.56 FEET, TO THE NORTHEAST CORNER OF SAID FARM 43; THENCE DEPARTING SAID NORTHEAST CORNER, NORTH 89' 30' 02" EAST, A DISTANCE OF 60.00 FEET, TO THE NORTHEAST CORNER OF SAID FARM 43; THENCE DEPARTING SAID NORTHEAST CORNER, NORTH 89' 30' 02" EAST, A DISTANCE OF 60.00 FEET, TO THE POINT OF BEGINNING.

## TOGETHER WITH

RIGHT-OF-WAY LYING IN SECTION 10, TOWNSHIP 1 SOUTH, RANGE 25 EAST ACCORDING TO THE DINSMORE COMPANY'S OFFICIAL MAP OF DINSMORE AND DINSMORE FARMS, PREPARED AUGUST, 1933, UNDER DIRECTION OF ROBERT M. ANGAS, CIVIL ENGINEER, ALL IN DUVAL COUNTY, FLORIDA AND BEING MORE PARTICULARLY DESCRIBED AS FOLLOWS:

# RIGHT-OF-WAY CLOSURE #3

FOR A POINT OF REFERENCE, COMMENCE AT THE NORTHWEST CORNER OF SECTION 11, TOWNSHIP 1 SOUTH, RANGE 25 EAST OF SAID DUVAL COUNTY; THENCE WEST ALONG THE NORTH LINE OF SAID SECTION 11 SOUTH 89' 38' 33" WEST, A DISTANCE OF 2,645.33 FEET; THENCE DEPARTING THE NORTH LINE OF SAID SECTION 10, SOUTH 00' 15' 29" EAST, ALONG THE WEST LINE OF FARM 25 AND FARM 26, SECTION 10, A DISTANCE OF 1,318.69 FEET, TO THE SOUTHWEST CONNER OF SAID FARM 26; THENCE DEPARTING SAID SOUTHWEST CORNER, SOUTH 89' 30' 02" WEST, A DISTANCE OF 2,098.39 FEET TO A POINT ON THE SOUTHWEST CONNER OF SAID FARM 26; THENCE DEPARTING SAID SOUTHWEST CORNER, SOUTH 89' 30' 02" WEST, A DISTANCE OF 1,318.69 FEET TO A POINT ON THE SOUTHWEST IGHT-OF-WAY LINE OF NORFOLK SOUTHERN TAILROAD; THENCE ALONG SAID SOUTHWEST RIGHT-OF-WAY LINE, SOUTH 40' 56' 14" EAST, A DISTANCE OF 115.70 FEET TO THE POINT OF BEGINNING; THENCE CONTINUING ALONG SAID SOUTHWEST RIGHT-OF-WAY LINE, SOUTH 40' 56' 14" EAST, A DISTANCE OF 92.12 FEET TO THE POINT OF BEGINNING; THENCE CONTINUING ALONG SAID SOUTHWEST RIGHT-OF-WAY LINE, SOUTH 40' 56' 14" EAST, A DISTANCE OF 92.12 FEET TO TS INTERSECTION WITH THE WEST LINE OF FARM 54, SECTION 10; THENCE SOUTH 00' 17' 44" EAST, ALONG THE WEST LINES OF FARM 54 AND FARM 53, A DISTANCE OF 1,132.02 FEET TO THE SOUTHWEST CORNER OF SAID FARM 53; THENCE DEPARTING SAID SOUTHWEST CORNER SOUTH 89' 25' 06" WEST, A DISTANCE OF 60 00 FEET TO THE SOUTHEAST CORNER OF FARM 60, SECTION 10; THENCE NORTH 00' 17' 44" WEST, ALONG THE EAST LINES OF SAID FARM 60 AND FARM 59, SECTION 10, A DISTANCE OF 1,233.40 FEET, TO THE POINT OF BEGINNING.



Page 18 of 18